



FINAL CY2023 PHASE 1 RC DRILL RESULTS

MINYARI DOME PROJECT

Antipa Minerals Ltd (**ASX: AZY**) (**Antipa** or the **Company**) is pleased to announce final Phase 1 drill results for its 100%-owned Minyari Dome Gold-Copper Project in the Paterson Province of Western Australia (Figures 6 and 7).

Highlights

- Assay results have been returned for the outstanding 4,246m of 7,300m Phase 1 reverse circulation (RC) drilling at the Minyari Dome Project.
- Notable new **Minyari North** intersections include:
 - 4m at 2.0 g/t gold from 112m down hole in 23MYC0395
 - 66m at 0.5 g/t gold from 132m down hole in 23MYC0398, including:
 - 1m at 1.4 g/t gold and 0.07% copper from 133m
 - 3m at 3.4 g/t gold and 0.15% copper from 141m, also including:
 - 1m at 9.5 g/t gold and 0.29% copper from 143m
 - 7m at 2.3 g/t gold and 0.03% copper from 167m, also including:
 - 1m at 11.4 g/t gold from 167m, and
 - 1m at 3.4 g/t gold and 0.06% copper from 172m
 - 4m at 1.8 g/t gold from 172m down hole in 23MYC0409
- No significant mineralisation intersected at the Minyari Plunge offset target.
- Preparation for follow-up drilling at the recent near-surface, high-grade GEO-01 gold discovery
 and maiden drilling at the high-potential Tetris (Havieron lookalike) and Pacman targets is
 well advanced.

Antipa's Managing Director, Roger Mason commented

"Our CY2023 Phase 1 drilling campaign at Minyari Dome has successfully delivered a new near-surface, highgrade gold discovery at GEO-01 with today's results showing further mineralised intersections at the Minyari North target.

We will now refocus our attention on the near-surface, potential open pit amenable, opportunities at the GEO-01 discovery as well as the Tetris and Pacman targets. Concurrently, we will evaluate the continuity of the observed Minyari North high-grade gold mineralisation and look forward to the next phase of 2023 exploration across the entire Minyari Dome Project. We remain confident in our objective of delivering a significant upgrade to our existing resource as we continue the systematic RC and diamond core drill testing of our high-potential targets scheduled for the remainder of this calendar year."



CY2023 MINYARI DOME PROJECT EXPLORATION PROGRAMME

On 24 May 2023, Antipa announced the commencement of the Minyari Dome Project CY2023 Exploration Programme. The programme is focused on high-impact exploration and is scheduled to include a total of 12,000m to 15,000m of drilling, soil geochemical sampling.

Final Phase 1 RC Drill Results

Final drill results for the 7,346m Phase 1 Minyari Dome RC drill programme have been returned, encompassing 24 RC holes for 4,246m across seven targets including Minyari North, Minyari Plunge offset target, Chicane and a selection of four geophysical targets all within one kilometre of the Minyari deposit (refer Tables 1 and 2 and Figures 1 to 4).

Minyari North

A total of 15 RC drill holes for 2,800m completed at Minyari North returned several ore grade intersections plus a number of thick (10 to 100m) zones of low-grade copper mineralisation with associated weak gold mineralisation. Geological interpretations at Minyari North are ongoing, prioritising definition of the continuity of the high-grade gold mineralisation in preparation for a potential maiden resource estimate.

Phase 1 Minyari North intersections include:

- 4m at 2.0 g/t gold from 112m down hole in 23MYC0395
- **66m at 0.5 g/t gold** from 132m down hole in 23MYC0398, including:
 - 1m at 1.4 g/t gold and 0.07% copper from 133m
 - 3m at 3.4 g/t gold and 0.15% copper from 141m, also including:
 - 1m at 9.5 g/t gold and 0.29% copper from 143m
 - 7m at 2.3 g/t gold and 0.03% copper from 167m, also including:
 - 1m at 11.4 g/t gold from 167m, and
 - 1m at 3.4 g/t gold and 0.06% copper from 172m
- 4m at 1.8 g/t gold from 172m down hole in 23MYC0409

Minyari Plunge Offset Target

Testing of the Minyari Plunge offset target was limited to two RC drill holes for 616m which did not intersect any significant mineralisation. The presence of thick folded mafic intrusions have effectively sterilised the meta-sediment hosted target area. The Minyari Plunge fault offset target was at considerable depth, representing a lower priority underground opportunity. Current and future Minyari Dome exploration will focus on the nearer-surface, potential open pit amenable opportunities such as GEO-01.



GP19

Two RC drill holes for 182m were completed at geophysical target GP19, a coincident Gradient Array Induced Polarisation (**GAIP**) chargeability and magnetic anomaly, located approximately 250m along trend from Minyari North. Drill hole 23MYC0401 returned 16m at 0.09 g/t gold with associated weak copper mineralisation and is viewed as a low-priority "near miss" hole for possible drill follow-up.

Chicane and Remaining Geophysical Targets

A single 210m drill hole at Chicane intersected several 2 to 16m intervals of low-grade gold (0.10 to 0.34 g/t) mineralisation. Four RC drill holes for 438m completed at the remaining three geophysical targets, being magnetic and/or GAIP anomalies, did not return any significant drill intersections and no follow-up drilling is currently envisaged.

GEO-01 Discovery Exploration Activities

The exciting Phase 1 first-pass, broad spaced RC drill results returned at GEO-01 warrant a reevaluation of the CY2023 exploration programme, with follow-up RC ± diamond core drilling now in planning (refer ASX announcement 2 August 2023).

Gold \pm copper mineralisation at the GEO-01 discovery is hosted by meta-sediments and meta-dolerite displaying intense hydrothermal alteration and variable quartz \pm calcite \pm sulphide veining \pm brecciation, which commences from near surface, beneath just 3m to 16m of sand \pm laterite cover. The main zone of mineralisation is interpreted to be between 100m to 150m thick and remains open in most directions, representing the potential for a significant, open pit amenable, maiden resource opportunity.

A total of 106 one metre re-split samples have been submitted for assay to identify potential zones of narrower higher-grade gold mineralisation within the original GEO-01 four metre composite samples. These assay results are expected during the second half of October.

Planning of follow-up drilling to extend the thick high-grade GEO-01 gold mineralisation is well advanced, with infill and extensional RC \pm diamond core drilling currently scheduled to commence during the second-half of September.

Tetris and Pacman Exploration Activities

Preparation for drill testing the Tetris target is well advanced, with diamond core drilling currently scheduled for the first half of October (Figure 5). Tetris is a close lookalike of the 5.5 million ounce Havieron deposit (LSE: GGP), showing a similar bulls-eye shaped, sized and amplitude magnetic anomaly. The WA Government awarded Antipa a grant of A\$220,000 to co-fund the upcoming drilling programme providing strong validation of the high-potential exploration opportunity presented at Tetris.

Drill testing at Pacman will also be supported by the WA Government, with a second co-funding grant of A\$220,000 awarded to test the multiple Havieron and Nifty analogue targets (Figure 5). In preparation for diamond drill testing, currently scheduled to commence during the second half of October, Antipa recently completed an airborne gravity gradiometer (**AGG**) geophysical survey and is planning to complete a detailed aeromagnetic survey in early September.



The CY2023 Minyari Dome Project exploration programme and budget is subject to ongoing review based on results, field conditions, contractor availability and pricing, and other relevant matters.

Release authorised by

Roger Mason Managing Director

For further information, please visit <u>www.antipaminerals.com.au</u> or contact:

Roger Mason	Mark Rodda	Michael Vaughan
Managing Director	Executive Director	Media Relations
Antipa Minerals Ltd	Antipa Minerals Ltd	Fivemark Partners
+61 (0)8 9481 1103	+61 (0)8 9481 1103	+61 (0)422 602 720

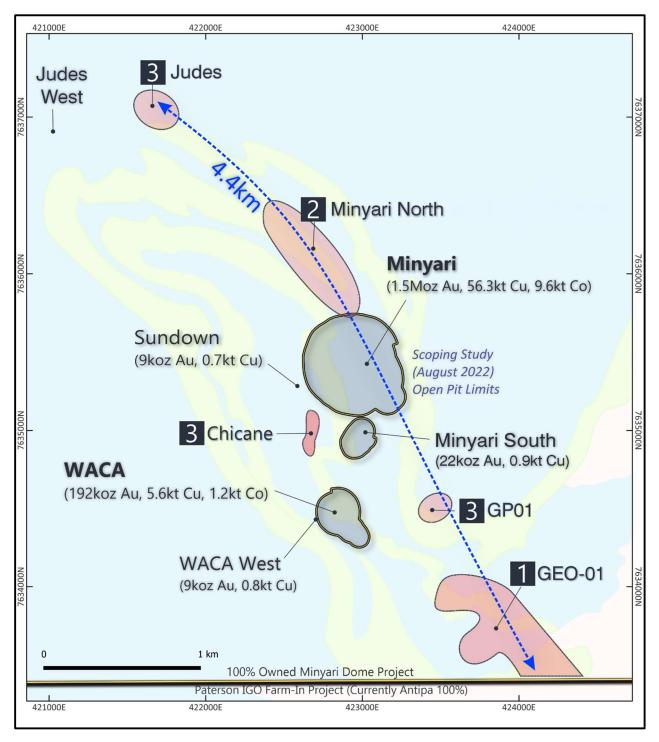


Figure 1: Map of the southern region of the Minyari Dome Project showing the resource locations, plus GEO-01, Minyari North, Minyari Plunge, GP01, Chicane and other prospect locations. NB: Over interpreted geology base with a Regional GDA2020 / MGA Zone 51 co-ordinates, 1km grid.

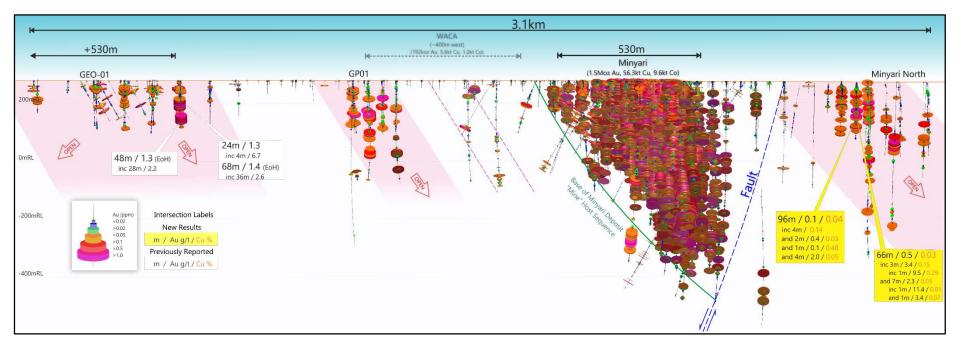


Figure 2: Long Section from GEO-01 to Minyari North (including Minyari and GP01) showing gold drill intercepts and interpreted key features including plunging gold-copper mineralisation zones and the Minyari Fault. Note the highly prospective 3.1km trend which extends to 4.4km including the Judes copper-silver-gold deposit. NB: 200m Local Grid co-ordinates, looking toward Local Grid 270° (or 238° MGA Zone 51 Grid).



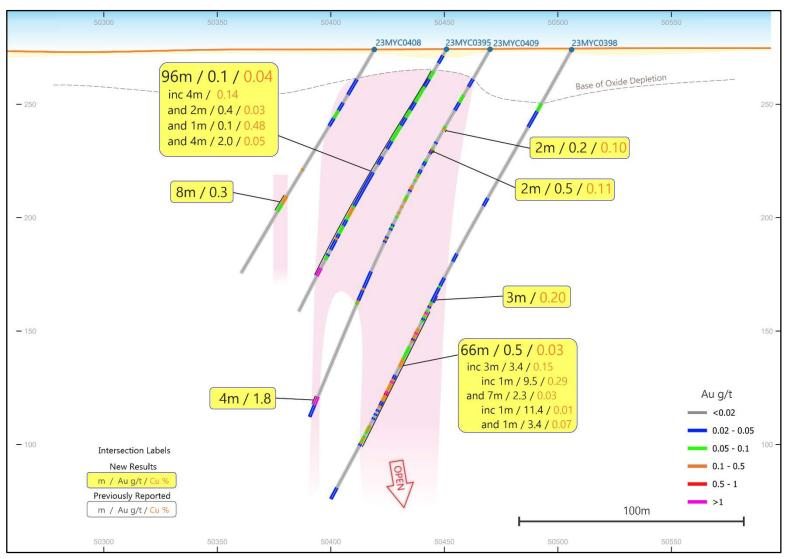


Figure 3: Minyari North prospect stacked cross-section 101,350mN showing RC gold-copper drill intercepts. NB: 50m elevation (RL) and 100m easting Local Grid co-ordinates, looking toward Local Grid 360° (or 328° MGA Zone 51 Grid).

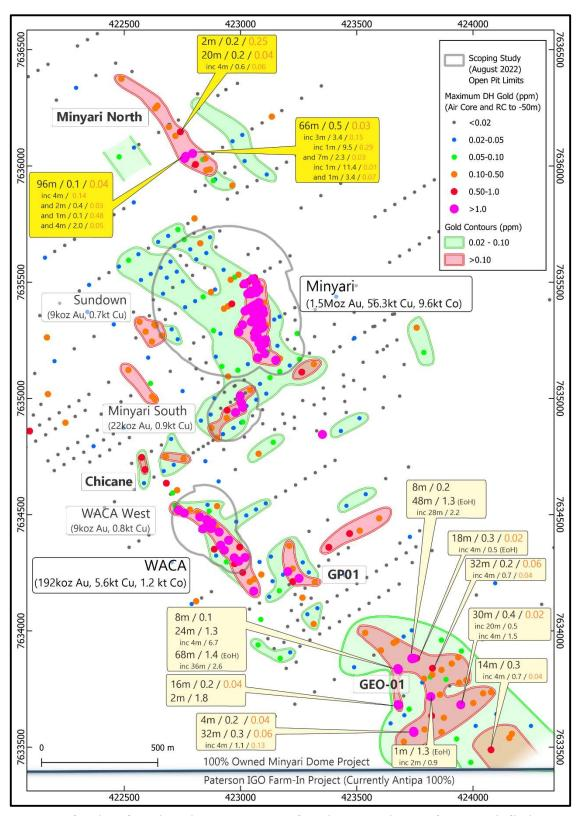


Figure 4: Map showing the Minyari Dome resource locations, Scoping Study open pit limits, prospect locations for GEO-01, Minyari North, GP01 and Chicane, and contoured (50m depth constrained) maximum down-hole gold drill results. Note the large scale of the GEO-01 air core anomaly which is the size of the flagship Minyari deposit (700m by 400m), and remains open in several directions, identifying a substantial near surface potential maiden resource opportunity. NB: Regional GDA2020 / MGA Zone 51 co-ordinates, 500m grid.

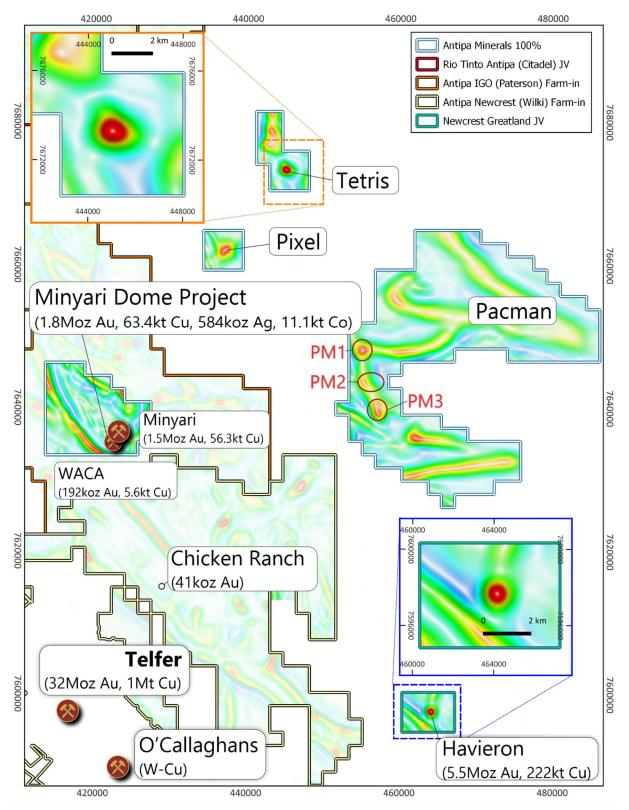


Figure 5: Plan showing 100% owned Minyari Dome Project (and partial region of Wilki Project) aeromagnetics highlighting comparison of the bulls-eye magnetic high anomalies for the 5.5Moz gold and 222kt copper Havieron deposit and the Tetris target. Both Havieron and Tetris also have partially coincident gravity high anomalies. Also note the Pacman and Pixel target magnetic high areas, with PM2 and PM3 including partially coincident gravity high anomalies (not shown). NB: Over Airborne magnetic image and Regional GDA2020 / MGA Zone 51 co-ordinates, 20km grid (2 x insets with 4km grid and scale bars).

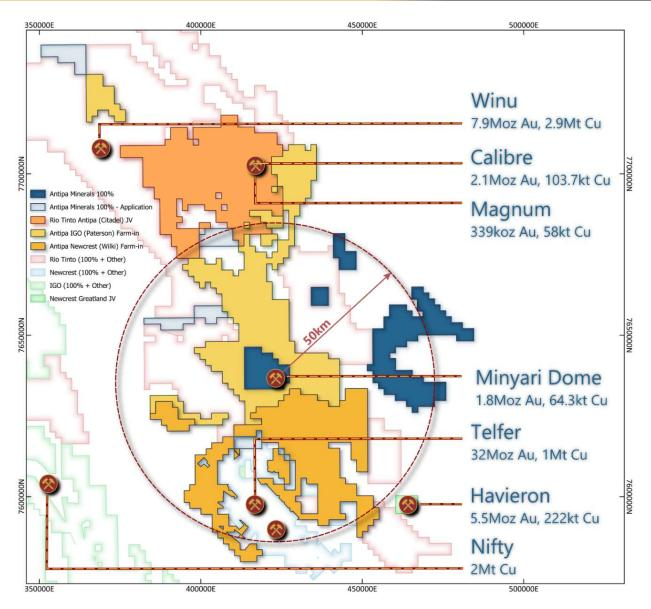


Figure 6: Plan showing location of Antipa 100% owned tenements, Rio Tinto-Antipa Citadel Joint Venture Project, including the Calibre and Magnum resources. Also shows Antipa-Newcrest Wilki Farm-in, Antipa-IGO Paterson Farm-in, Newcrest Mining Ltd's Telfer Mine and O'Callaghans deposit, Rio Tinto's Winu deposit, Newcrest-Greatland Gold's Havieron deposit and Cyprium's Nifty Mine.

NB: Rio and IGO tenement areas include related third-party Farm-ins/Joint Ventures.

NB: Regional GDA2020 / MGA Zone 51 co-ordinates, 50km grid.

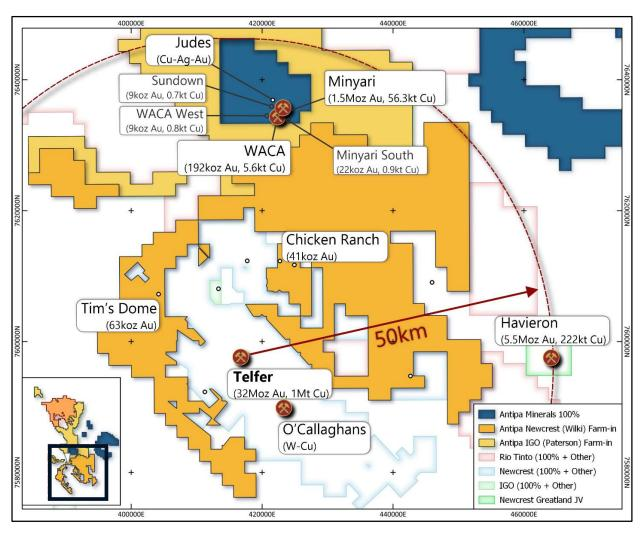


Figure 7: Project Location map showing southern portion of Antipa's Minyari Dome (100%) Project and 35km proximity to Newcrest Mining Ltd's Telfer Gold-Copper-Silver mine and 22Mtpa processing facility. NB: Regional GDA2020 / MGA Zone 51 co-ordinates, 20km grid.



About Antipa Minerals: Antipa Minerals Ltd (ASX: AZY) (**Antipa** or the **Company**) is a leading mineral exploration company with a strong track record of success in discovering world-class gold-copper deposits in the highly prospective Paterson Province of Western Australia. The Company's exploration and advancement programme is focused on identifying and unlocking the full potential of the region, which offers significant opportunities for profitable mining operations.

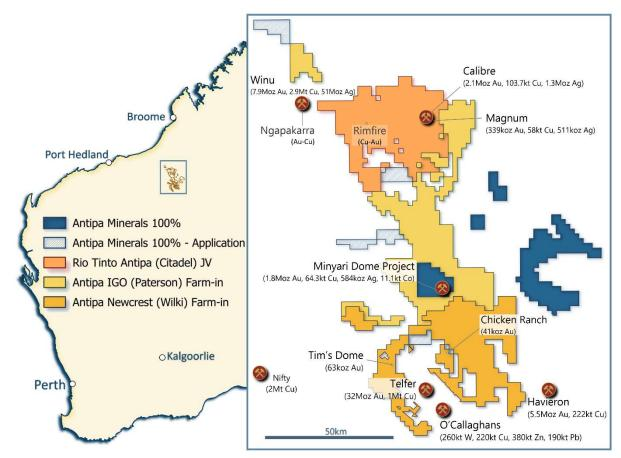
The Company's tenement holding covers over 5,100 square kilometres in a region that is home to Newcrest's world-class Telfer mine and some of the world's more recent large copper-gold deposits including Rio Tinto's Winu and Newcrest-Greatland Gold's Havieron.

Exploration success has led to the discovery of several major mineral deposits on Antipa's ground, including the wholly owned, flagship Minyari Dome Project. Minyari Dome currently hosts a 1.8 Moz gold resource (at 1.6 g/t) which was the subject of a recent Scoping Study (August 2022) confirming the potential for a sizeable initial development with further substantial upside.

Antipa is pursuing an aggressive drilling programme this year, targeting substantial and rapid growth to the existing gold-copper resources at Minyari Dome and delivering strong further value enhancement to the existing development opportunity.

Minyari Dome is complemented by three growth projects which have attracted major listed miners to agree multi-million-dollar farm-in and joint venture (JV) arrangements:

- Citadel Project (33% Antipa): Rio Tinto JV over 1,200km²
- Wilki Project (100% Antipa): Newcrest farming-in 1,470km²
- Paterson Project (100% Antipa): IGO farming-in 1,550km²



Forward-Looking Statements: This document may include forward-looking statements. Forward-looking statements include, but are not limited to, statements concerning Antipa Mineral Ltd's planned exploration programme and other statements that are not historical facts. When used in this document, the words such as "could," "plan," "estimate," "expect," "intend," "may," "potential," "should," and similar expressions are forward-looking statements. Although Antipa Minerals Ltd believes that its expectations reflected in these forward-looking statements are reasonable, such statements involve risks and uncertainties and no assurance can be given that actual results will be consistent with these forward-looking statements.



Table 3: Minyari Dome Project May 2022 Mineral Resource Estimate

Deposit	Au cut-	Category	Tonnes	Au grade	Cu grade	Ag grade	Co	Au	Cu	Ag	Co
	off		(Mt)	(g/t)	(%)	(g/t)	(%)	(oz)	(t)	(oz)	(t)
Minyari	0.5 Au	Indicated	15.00	1.17	0.19	0.54	0.04	567,000	27,800	259,600	5,930
Minyari	0.5 Au	Inferred	2.70	1.12	0.12	0.31	0.02	96,000	3,300	26,300	640
Minyari	1.5 Au	Indicated	4.40	2.30	0.26	0.83	0.03	328,000	11,400	118,400	1,450
Minyari	1.5 Au	Inferred	6.20	2.61	0.22	0.66	0.03	523,000	13,800	132,700	1,590
Total Minyari			28.30	1.66	0.20	0.59	0.03	1,514,000	56,300	537,000	9,610
WACA	0.5 Au	Indicated	1.69	0.97	0.11	0.17	0.02	52,000	1,900	9,400	310
WACA	0.5 Au	Inferred	1.54	1.02	0.12	0.18	0.02	51,000	1,800	9,100	300
WACA	1.5 Au	Inferred	1.63	1.69	0.11	0.17	0.03	89,000	1,900	9,000	560
Total WACA			4.86	1.23	0.11	0.18	0.02	192,000	5,600	27,500	1,170
Minyari South	0.5 Au	Inferred	0.15	4.51	0.56	1.04	0.05	22,000	900	5,100	80
Total Minyari S	outh		0.15	4.51	0.56	1.04	0.05	22,000	900	5,100	80
Sundown	0.5 Au	Inferred	0.20	1.38	0.36	0.72	0.03	9,000	700	4,700	60
Total Sundown	1		0.20	1.38	0.36	0.72	0.03	9,000	700	4,700	60
WACA West	0.5 Au	Inferred	0.39	0.73	0.17	0.81	0.03	9,000	700	10,200	120
WACA West	1.5 Au	Inferred	0.01	0.86	0.50	0.05	0.01	304	55	17	1
Total WACA We	est		0.40	0.73	0.18	0.79	0.03	9,304	755	10,217	121
Total Minyari [ome Proi	ect	33.92	1.60	0.19	0.54	0.03	1,746,304	64,255	584,517	11,041

Notes - Table 3:

- 1. Discrepancies in totals may exist due to rounding.
- 2. The resource has been reported at cut-off grades above 0.5 g/t and 1.5 g/t gold equivalent (Aueq); the calculation of the metal equivalent is documented below.
- 3. The 0.5 g/t and 1.5 g/t Aueq cut-off grades assume open pit and underground mining, respectively.
- 4. The resource is 100% owned by Antipa Minerals.

Table 4: Citadel Project (Antipa 33% and Rio Tinto 67% JV) May 2021 Mineral Resource Estimate

Citadel Pro	ject (Antipa 33%	b)							
Deposit	Au cut-off	Category	Tonnes (Mt)	Au grade (g/t)	Cu grade (%)	Ag grade (g/t)	Au (Moz)	Cu (t)	Ag (Moz)
Calibre	0.5 Au	Inferred	92	0.72	0.11	0.46	2.10	104,000	1.3
Magnum	0.5 Au	Inferred	16	0.70	0.37	1.00	0.34	58,000	0.5
Total Citade	el Project (100% ba	sis)	108	0.72	0.15	0.54	2.44	162,000	1.8

Notes - Table 4:

- 1. The resource has been reported at cut-off grades above 0.5 g/t and 0.8 g/t gold equivalent (Aueq); the calculation of the metal equivalent is documented below.
- 2. Both the 0.5 g/t and 0.8 g/t Aueq cut-offs assume large scale open pit mining.
- 3. The resource tonnages tabled are on a 100% basis, with Antipa's current joint venture interest being approximately 33%.
- 4. Small discrepancies may occur due to the effects of rounding.



Table 5: Wilki Project (Antipa 100%) May 2019 Mineral Resource Estimate

Wilki Project (1	100%)				
Deposit	Au cut-off	Category	Tonnes (Mt)	AU grade (g/t)	Au (oz)
Chicken Ranch	0.5 Au	Inferred	0.8	1.6	40,300
Tims Dome	0.5 Au	Inferred	1.8	1.1	63,200
Total Wilki Projec	ct		2.4	1.3	103,500

Notes - Table 5:

- 1. Small discrepancies may occur due to the effects of rounding.
- 2. Wilki Project Mineral Resources are tabled on a 100% basis, with Antipa's current interest being 100%.

Competent Persons Statement – Exploration Results: The information in this document that relates to Exploration Results is based on and fairly represents information and supporting documentation compiled by Mr Roger Mason, a Competent Person who is a Member of The Australasian Institute of Mining and Metallurgy. Mr Mason is a full-time employee of the Company. Mr Mason is the Managing Director of Antipa Minerals Limited, is a substantial shareholder of the Company and is an option holder of the Company. Mr Mason has sufficient experience relevant to the style of mineralisation and type of deposit under consideration and to the activity being undertaking to qualify as a Competent Person as defined in the 2012 Edition of the 'Australasian Code for Reporting of Exploration Results, Mineral Resources and Ore Reserves'. The Company confirms that the form and context in which the Competent Person's findings are presented have not been materially modified from the original market announcements, all of which are available to view on www.asx.com.au. Mr Mason, whose details are set out above, was the Competent Person in respect of the Exploration Results in these original market announcements.

Competent Persons Statement - Mineral Resource Estimations for the Minyari Dome Project Deposits, Calibre Deposit, Magnum Deposit and Chicken Ranch Area Deposits and Tim's Dome Deposit: The information in this document that relates to relates to the estimation and reporting of the Minyari Dome Project deposits Mineral Resources is extracted from the report entitled "Minyari Dome Project Gold Resource Increases 250% to 1.8 Moz" created on 2 May 2022 with Competent Persons Ian Glacken, Jane Levett, Susan Havlin and Victoria Lawns, the Tim's Dome and Chicken Ranch deposits Mineral Resources is extracted from the report entitled "Chicken Ranch and Tims Dome Maiden Mineral Resources" created on 13 May 2019 with Competent Person Shaun Searle, the Calibre deposit Mineral Resource information is extracted from the report entitled "Calibre Gold Resource Increases 62% to 2.1 Million Ounces" created on 17 May 2021 with Competent Person Ian Glacken, and the Magnum deposit Mineral Resource information is extracted from the report entitled "Calibre and Magnum Deposit Mineral Resource JORC 2012 Updates" created on 23 February 2015 with Competent Person Patrick Adams, all of which are available to view on www.antipaminerals.com.au and www.asx.com.au. The Company confirms that it is not aware of any new information or data that materially affects the information included in the original market announcements and that all material assumptions and technical parameters underpinning the estimates in the relevant original market announcements continue to apply and have not materially changed. The Company confirms that the form and context in which the Competent Person's findings are presented have not been materially modified from the original market announcements.

The information in this document that relates to the **Scoping Study for the Minyari Dome Project** is extracted from the report entitled "Strong Minyari Dome Scoping Study Outcomes" reported on 31 August 2022 which was compiled by Competent Person Roger Mason, which is available to view on www.asx.com.au. The Company confirms that it is not aware of any new information or data that materially affects the information included in the original market announcement and that all material assumptions and technical parameters underpinning the study in the relevant original market announcement continue to apply and have not materially changed. The Company confirms that the form and context in which the Competent Person's findings are presented have not been materially modified from the original market announcement.



Gold Metal Equivalent Calculations

Gold Metal Equivalent Information - Minyari Dome Project Mineral Resource Gold Equivalent reporting cut-off grade:

The 0.5 g/t and 1.5 g/t Aueq cut-off grades assume open pit and underground mining, respectively.

A gold equivalent grade (**Aueq**) has been calculated from individual gold, copper, silver and cobalt grades. This equivalent grade has been calculated and declared in accordance with Clause 50 of the JORC Code (2012), using the following parameters:

- The metal prices used for the calculation are as follows:
 - US\$ 1,944 per oz gold
 - US\$ 4.74 per lb copper
 - US\$ 25.19 per oz silver
 - US\$ 77,380 per tonne cobalt
- An exchange rate (A\$:US\$) of 0.7301 was assumed
- Metallurgical recoveries for by-product metals, based upon Antipa test-work in 2017 and 2018, are as follows:
 - Copper = 85.0%, Silver = 85%, Cobalt = 68%
- The gold equivalent formula, based upon the above commodity prices, exchange rate and recoveries, is thus:
 - **Aueq** = (Au g/t) + (Ag g/t * 0.011) + (Cu % * 1.42) + (Co % * 8.42)

Gold Metal Equivalent Information - Calibre Mineral Resource Gold Equivalent reporting cut-off grade and Gold Equivalent grade:

A gold equivalent grade (**Aueq**) has been calculated from individual gold, copper and silver grades. This equivalent grade has been calculated and declared in accordance with Paragraph 50 of the JORC Code, using the following parameters:

- The metal prices used for the calculation are as follows:
 - US\$ 1,874 /oz gold
 - US\$ 4.50 /lb copper
 - US\$ 25.25 /oz silver
- An exchange rate (A\$:US\$) of 0.722 was assumed.
- Metallurgical recoveries, based upon Antipa test-work in 2014, are as follows:
 - Gold = 84.5%, Copper = 90.0%, Silver = 85.4%
- A factor of 105% (as with the previous estimate) has been applied to the recoveries for gold, copper and silver
 to accommodate further optimisation of metallurgical performance. Antipa believes that this is appropriate,
 given the preliminary status of the recovery test-work.
- Tungsten has not been estimated and does not contribute to the equivalent formula.
- The gold equivalent formula, based upon the above commodity prices, exchange rate, recoveries, and using individual metal grades provided by the Citadel Project Mineral Resource Estimate table, is thus:
 - **Aueq =** Au (g/t) + (1.75*Cu%) + (0.014*Ag g/t)

Gold Metal Equivalent Information - Magnum Mineral Resource Gold Equivalent reporting cut-off grade:

A gold equivalent grade (**Aueq**) has been calculated from individual gold, copper, silver and tungsten grades. This equivalent grade has been calculated and declared in accordance with Paragraph 50 of the JORC Code, using the following parameters:

- The metal prices used for the calculation are as follows:
 - US\$ 1,227 /oz gold
 - US\$ 2.62 /lb copper
 - US\$ 16.97 /oz silver
 - US\$ 28,000 /t WO₃ concentrate
- An exchange rate (A\$:US\$) of 0.778 was assumed.
- Metallurgical recoveries, based upon Antipa test-work in 2014, are as follows:
 - Gold = 84.5%, Copper = 90.0%, Silver = 85.4% and W = 50.0%
- A factor of 105% (as with the previous estimate) has been applied to the recoveries for gold, copper and silver
 to accommodate further optimisation of metallurgical performance. Antipa believes that this is appropriate,
 given the preliminary status of the recovery test-work.
- Note that the tungsten recovery of 50% is considered indicative at this preliminary stage based on the initial metallurgical findings.
- Conversion of W% to WO₃% grade requires division of W% by 0.804.
- The gold equivalent formula, based upon the above commodity prices, exchange rate, and recoveries, is thus:
 - **Aueq** = $(Au (g/t) \times 0.845) + ((\%Cu \times (74.32/50.69) \times 0.90)) + ((Ag (g/t) \times (0.70/50.69) \times 0.854)) + ((\%W/0.804 \times (359.80/50.69) \times 0.50))$

It is the Company's opinion that all the metals included in the metal equivalents calculations above have a reasonable potential to be recovered and sold.

Table 1: Minyari Dome Project - 2023 RC Drill Hole Intersections - Gold-Copper-Silver-Cobalt

23HWC0394 MY Plunge	Hole ID	Prospect	From (m)	To (m)	Interval (m)	Gold (g/t)	Copper	Silver (g/t)	Cobalt
23MYC0394 MY Plunge 148 152 4 0.02 393 0.07 59 23MYC0395 MY North 20 116 96 0.14 352 0.06 52 10cluding 36 40 4 0.04 1.370 0.08 87 10cluding 36 40 4 0.04 1.370 0.08 87 10cluding 107 108 1 0.09 4,840 0.59 338 85 2 0.42 325 0.06 80 10cluding 112 116 4 1.99 543 0.17 52 23MYC0396 MY Plunge 140 144 4 0.01 1 0.59 8 80 23MYC0396 MY Plunge 280 284 4 0.01 368 0.06 16 6 23MYC0396 MY Plunge 300 304 4 0.10 43 0.03 15 23MYC0397 MY North 148 150 2 0.02 2,478 0.27 166 23MYC0397 MY North 150 151 1 0.08 311 0.08 63 23MYC0397 MY North 150 151 1 0.08 311 0.08 63 23MYC0397 MY North 152 122 20 0.17 446 0.05 58 10cluding 192 196 4 0.60 674 0.10 94 11cluding 192 196 4 0.60 674 0.10 94 11cluding 208 212 4 0.11 147 0.01 27 23MYC0398 MY North 128 130 2 0.09 733 0.11 93 23MYC0398 MY North 128 130 2 0.09 733 0.11 93 23MYC0398 MY North 128 130 2 0.09 733 0.11 93 23MYC0398 MY North 132 198 66 0.49 297 0.06 44 11cluding 141 142 1 0.42 1,385 0.14 92 23MYC0399 MY North 0.04 4 4 4 0.03 817 0.02 72 23MYC0399 MY North 0.04 4 4 4 0.03 817 0.02 72 23MYC0399 MY North 0.04 4 4 4 0.03 817 0.02 72 23MYC0399 MY North 0.04 4 4 4 0.03 817 0.02 72 23MYC0399 MY North 0.04 0.05 0.0	22147/0204			00	4				
23MVC0395									
Including 83 85 2									
Including 107 108 1	251411 C0353								
Including 107 108									
Including 112 116 4 1.99 543 0.17 52 22MYC0396 MY Plunge 280 284 4 0.01 368 0.06 16 16 22MYC0396 MY Plunge 300 304 4 0.10 43 0.03 15 22MYC0396 MY Plunge 384 396 12 0.01 310 0.06 54 32MYC0397 MY North 150 151 1 0.08 311 0.08 63 63 63 63 63 63 63 6		J							
23MYC0396 MY Plunge 140 144 4 0.01 1 0.59 8 23MYC0396 MY Plunge 280 284 4 0.01 368 0.06 16 23MYC0397 MY Plunge 300 304 4 0.10 43 0.03 15 23MYC0397 MY North 148 150 2 0.20 2,478 0.27 166 23MYC0397 MY North 150 151 1 0.08 311 0.08 63 23MYC0397 MY North 150 151 1 0.08 311 0.08 63 23MYC0397 MY North 192 212 20 0.17 446 0.05 58 10cluding 192 196 4 0.60 674 0.10 94 10cluding 208 212 4 0.11 147 0.01 27 23MYC0398 MY North 120 121 1 0.10 137 0.02 18 23MYC0398 MY North 124 127 3 0.04 1157 0.02 18 23MYC0398 MY North 128 130 2 0.09 733 0.11 93 23MYC0398 MY North 128 130 2 0.09 733 0.11 93 23MYC0398 MY North 128 130 2 0.09 733 0.11 93 23MYC0398 MY North 14 14 17 3 0.04 1.953 0.23 267 10cluding 131 140 1 1.06 65 0.09 134 10cluding 131 144 1 1.06 65 0.09 134 10cluding 141 142 1 0.04 1.358 0.04 49 23MYC0399 MY North 10 120 121 1 0.00 1 0.00 127 23MYC0399 MY North 192 198 66 0.09 297 0.06 44 10cluding 141 142 1 0.02 1 0.09 733 0.11 93 23MYC0399 MY North 10 120 121 1 0.04 0.50 0.09 134 10cluding 141 142 1 0.02 1 0.09 733 0.11 93 23MYC0399 MY North 10 120 121 1 0.04 0.50 0.09 134 23MYC0399 MY North 10 120 121 1 0.04 0.50 0.00 0.00 134 23MYC0399 MY North 10 120 121 1 0.04 0.50 0.00 0.00 0.00 0.00 0.00 0.00									
23MYC0396 MY Plunge 280 284 4	23MYC0396	-							
23MYC0396 MY Plunge 300 304 4 0.10 43 0.03 15 54 23MYC0397 MY North 148 150 2 0.20 2,478 0.27 166 53 23MYC0397 MY North 150 151 1 0.08 311 0.08 63 23MYC0397 MY North 150 151 1 0.08 311 0.08 63 23MYC0397 MY North 150 151 1 0.08 311 0.08 63 23MYC0397 MY North 150 151 1 0.08 311 0.08 63 23MYC0398 MY North 120 121 1 0.10 137 0.02 18 23MYC0398 MY North 120 121 1 0.10 137 0.02 18 23MYC0398 MY North 124 127 3 0.04 1,953 0.23 267 23MYC0398 MY North 132 198 66 0.49 227 0.06 44 1.04 1									
23MYC0396 MY Plunge 384 396 12 0.01 310 0.06 54									
23MYC0397 MY North 148 150 2 0.20 2,478 0.27 166 63 23MYC0397 MY North 150 151 1 0.08 311 0.08 63 23MYC0397 MY North 152 212 20 0.17 446 0.05 58 10cluding 208 212 4 0.11 147 0.01 27 23MYC0398 MY North 120 121 1 0.10 137 0.02 18 23MYC0398 MY North 124 127 3 0.04 1,953 0.23 267 23MYC0398 MY North 128 130 2 0.09 733 0.11 93 23MYC0398 MY North 132 198 66 0.49 297 0.06 44 10cluding 133 134 1 1.40 652 0.09 134 10cluding 141 142 1 0.42 1,385 0.14 92 23MYC0399 MY North 40 44 4 1 9.52 2,900 0.33 262 23MYC0399 MY North 52 67 15 0.02 906 0.15 66 23MYC0399 MY North 52 67 15 0.02 906 0.15 66 23MYC0399 MY North 17 118 1 0.04 865 0.12 65 23MYC0399 MY North 17 118 1 0.04 865 0.12 65 23MYC0399 MY North 17 118 1 0.04 865 0.12 65 23MYC0399 MY North 10 121 1 0.11 281 0.03 57 23MYC0399 MY North 10 121 1 0.11 281 0.03 57 23MYC0399 MY North 10 121 1 0.11 281 0.03 57 23MYC0399 MY North 10 121 1 0.11 281 0.03 57 23MYC0399 MY North 120 121 1 0.11 281 0.03 57 23MYC0399 MY North 120 121 1 0.11 281 0.03 57 23MYC0309 MY North 125 127 2 0.14 188 0.06 38 23MYC0309 MY North 125 127 2 0.14 188 0.06 38 23MYC0309 MY North 125 127 2 0.14 188 0.06 38 23MYC0309 MY North 125 127 2 0.14 188 0.06 38 23MYC0309 MY North 125 137 27 6 4 0.01 312 0.05 354 0.08 38 23MYC0309 MY North 126 127 2 0.14 188 0.06 0.08 38 23MYC0309 MY North 126 127 2 0.14 188 0.06 0.08 38 23MYC0309 MY North 126 127 2 0.04 1312 0.05 354 0.08 38 23MYC0300 MY North 126 138 138 0.08 139 0.08 139 0.08 139 0.08 130 0.									
23MYC0397 MY North 192 196 4 0.60 674 0.10 94 1 1 1 1 1 1 1 1 1									
23MYC0397							•		
Including 192 196									
Including 208 212 4 0.11 147 0.01 27 23MYC0398 MY North 124 127 3 0.04 1,953 0.23 267 23MYC0398 MY North 128 130 2 0.09 733 0.11 93 23MYC0398 MY North 132 198 66 0.09 733 0.11 93 23MYC0398 MY North 132 198 66 0.09 27 0.06 44 10.04 1.35 1.00 1.00 1									
23MYC0398		_							
	23MYC0398								
23MYC0398									
23MYC0398							•		
Including 133 134									
Including									
Including 143									
Including 167 174 7 2.34 340 0.10 39 23MYCO399 MY North 40 44 4 4 0.03 817 0.20 27 23MYCO399 MY North 52 67 15 0.02 906 0.15 66 65 23MYCO399 MY North 10 98 8 0.04 865 0.12 65 65 23MYCO399 MY North 117 118 1 0.20 89 0.02 16 65 23MYCO399 MY North 120 121 1 0.11 281 0.03 57 23MYCO399 MY North 120 121 1 0.11 281 0.03 57 23MYCO399 MY North 129 130 1 0.05 354 0.08 38 23MYCO400 MY North 24 28 4 0.02 605 0.08 112 23MYCO400 MY North 24 28 4 0.02 605 0.08 112 23MYCO400 MY North 36 44 8 0.13 420 0.13 82 23MYCO401 GP19 40 56 16 0.09 253 0.05 37 23MYCO405 MY North 66 69 3 0.03 392 0.07 62 23MYCO405 MY North 78 79 1 0.02 358 0.08 61 23MYCO405 MY North 82 88 6 0.03 366 0.09 57 23MYCO405 MY North 92 93 1 0.02 358 0.08 61 23MYCO405 MY North 92 93 1 0.02 355 0.09 57 23MYCO405 MY North 92 93 1 0.02 355 0.09 57 23MYCO406 MY North 96 99 3 0.09 351 0.07 63 23MYCO406 MY North 75 76 1 0.06 38 0.08 48 23MYCO406 MY North 75 76 1 0.06 33 0.05 269 23MYCO406 MY North 73 74 1 0.03 163 0.05 269 23MYCO406 MY North 108 109 1 0.10 386 0.10 65 23MYCO406 MY North 112 113 1 0.10 268 0.08 42 23MYCO406 MY North 112 113 1 0.10 268 0.08 42 23MYCO406 MY North 112 113 1 0.10 268 0.08 42 23MYCO406 MY North 128 133 5 0.02 475 0.09 53 23MYCO406 MY North 177 174 2 0.02 573 0.07 44 23MYCO406 MY North 178 174 2 0.02 573 0.07 44 23MYCO406 MY North 188 149 1 0.34 1,820 0.33 669 23MYCO406 MY North 180 184 4 0.33 385 0.05 39 23MYCO407 MY North 4 8 4 0.04 422 0.08 22 23MYCO407 MY North 4									
23MYC0399 MY North 52 67 15 0.02 906 0.15 66 0.23MYC0399 MY North 52 67 15 0.02 906 0.15 66 0.23MYC0399 MY North 90 98 8 0.04 865 0.12 65 0.23MYC0399 MY North 117 118 1 0.20 89 0.02 16 0.23MYC0399 MY North 120 121 1 0.11 281 0.03 57 0.08 38 0.06 38 0.06 38 0.06 38 0.06 0.08 38 0.06 0.08 38 0.06 0.08 38 0.06 0.08		-					-		
23MYC0399 MY North 90 98 8 0.04 865 0.12 65 65 23MYC0399 MY North 117 118 1 0.20 89 0.02 16 52 23MYC0399 MY North 120 121 1 0.11 281 0.03 57 23MYC0399 MY North 125 127 2 0.14 188 0.06 38 23MYC0399 MY North 125 127 2 0.14 188 0.06 38 23MYC0400 MY North 129 130 1 0.05 354 0.08 38 23MYC0400 MY North 36 44 8 0.13 420 0.13 82 23MYC0400 MY North 36 44 8 0.13 420 0.13 82 23MYC0401 GP19 40 56 16 0.09 253 0.05 37 23MYC0401 GP19 72 76 4 0.01 312 0.10 52 23MYC0405 MY North 78 79 1 0.02 358 0.08 61 23MYC0405 MY North 82 88 6 0.03 366 0.09 57 23MYC0405 MY North 82 88 6 0.03 366 0.09 57 23MYC0405 MY North 82 88 6 0.03 366 0.09 57 23MYC0405 MY North 82 88 6 0.03 366 0.09 57 23MYC0405 MY North 92 93 1 0.02 355 0.09 57 23MYC0405 MY North 96 99 3 0.02 355 0.09 57 23MYC0406 MY North 96 99 3 0.02 355 0.09 57 23MYC0406 MY North 96 99 3 0.06 281 0.08 48 23MYC0406 MY North 73 74 1 0.03 163 0.05 269 23MYC0406 MY North 75 76 1 0.36 33 0.06 20 23MYC0406 MY North 108 109 1 0.10 386 0.10 65 23MYC0406 MY North 118 109 1 0.10 386 0.10 65 23MYC0406 MY North 118 121 8 0.04 420 0.10 55 32MYC0406 MY North 118 121 8 0.04 420 0.10 55 32MYC0406 MY North 128 133 5 0.02 475 0.09 53 23MYC0406 MY North 148 149 1 0.34 1,820 0.33 669 23MYC0406 MY North 148 149 1 0.34 1,820 0.33 669 23MYC0406 MY North 148 149 1 0.34 1,820 0.33 669 23MYC0406 MY North 148 149 1 0.34 1,820 0.33 669 23MYC0406 MY North 140 48 40 0.36 277 0.06 39 23MYC0407 MY North 40 44 40 0.05 355 0.05 39 23MYC0407 MY	23MYC0399								
23MYC0399 MY North 90 98 8 0.04 865 0.12 65									
23MYC0399 MY North 117 118 1 0.20 89 0.02 16 23MYC0399 MY North 120 121 1 0.11 281 0.06 38 38 23MYC0399 MY North 125 127 2 0.14 188 0.06 38 38 23MYC0400 MY North 129 130 1 0.05 354 0.08 38 23MYC0400 MY North 24 28 4 0.02 605 0.08 112 23MYC0400 MY North 36 44 8 0.13 420 0.13 82 23MYC0401 GP19 40 56 16 0.09 253 0.05 37 23MYC0401 GP19 72 76 4 0.01 312 0.10 52 23MYC0405 MY North 66 69 3 0.03 392 0.07 62 23MYC0405 MY North 78 79 1 0.02 358 0.08 61 23MYC0405 MY North 82 88 6 0.03 366 0.09 57 23MYC0405 MY North 92 93 1 0.02 355 0.09 57 23MYC0405 MY North 96 99 3 0.09 351 0.07 63 23MYC0406 MY North 63 66 3 0.09 351 0.07 63 23MYC0406 MY North 73 74 1 0.03 163 0.05 269 23MYC0406 MY North 73 74 1 0.03 163 0.05 269 23MYC0406 MY North 108 109 1 0.10 386 0.10 65 23MYC0406 MY North 112 113 1 0.10 268 0.08 42 23MYC0406 MY North 112 113 1 0.10 268 0.08 42 23MYC0406 MY North 114 152 8 0.16 824 0.18 224 23MYC0406 MY North 144 152 8 0.16 824 0.18 224 23MYC0406 MY North 148 149 1 0.34 1,820 0.33 669 23MYC0406 MY North 140 141 152 8 0.16 824 0.18 224 23MYC0406 MY North 140 141 152 8 0.16 824 0.18 224 23MYC0406 MY North 140 141 152 8 0.16 824 0.18 224 23MYC0406 MY North 140 141 152 8 0.16 824 0.18 224 23MYC0406 MY North 140 141 152 8 0.16 824 0.18 224 23MYC0406 MY North 140 141 152 156 1 0.03 337 0.08 52 23MYC0406 MY North 140 141 152 156 1 0.03 337 0.08 52 23MYC0406 MY North 140 141 152 156 1 0.03 337 0.06 32 23MYC0407 MY North 4 8 4 0.05 355 0.06 34 23MYC04									
23MYC0399 MY North 120 121 1 0.11 281 0.03 57 23MYC0399 MY North 125 127 2 0.14 188 0.06 38 38 23MYC0400 MY North 129 130 1 0.05 354 0.08 38 23MYC0400 MY North 24 28 4 0.02 605 0.08 112 23MYC0401 MY North 36 44 8 0.13 420 0.13 82 23MYC0401 GP19 40 56 16 0.09 253 0.05 37 23MYC0401 GP19 72 76 4 0.01 312 0.10 52 23MYC0405 MY North 66 69 3 0.03 392 0.07 62 23MYC0405 MY North 87 79 1 0.02 358 0.08 61 23MYC0405 MY North 82 88 6 0.03 366 0.09 57 23MYC0405 MY North 92 93 1 0.02 355 0.09 57 23MYC0405 MY North 96 99 3 0.09 351 0.07 63 23MYC0405 MY North 63 66 3 0.09 351 0.07 63 23MYC0406 MY North 63 66 3 0.06 281 0.08 48 23MYC0406 MY North 73 74 1 0.03 163 0.05 269 23MYC0406 MY North 108 109 1 0.10 386 0.10 65 23MYC0406 MY North 112 113 1 0.10 268 0.08 42 23MYC0406 MY North 112 113 1 0.10 268 0.08 42 23MYC0406 MY North 112 113 1 0.10 268 0.08 42 23MYC0406 MY North 114 1152 8 0.04 420 0.10 55 23MYC0406 MY North 128 133 5 0.02 475 0.09 53 23MYC0406 MY North 144 152 8 0.04 420 0.10 55 23MYC0406 MY North 148 149 1 0.34 1,820 0.33 669 23MYC0406 MY North 170 174 2 0.02 573 0.07 44 23MYC0406 MY North 180 184 4 0.33 188 0.03 21 23MYC0406 MY North 180 184 4 0.33 337 0.08 52 23MYC0406 MY North 180 184 4 0.05 355 0.06 34 224 23MYC0407 MY North 4 8 4 0.04 422 0.08 22 23MYC0407 MY North 4 8 4 0.05 355 0.06 34 23MYC0407 MY North 4 8 4 0.05 355 0.06 34 23MYC0407 MY North 56 57 1 0.01 426 0.09 25 23MYC0407 MY North 56 57 1 0.01 426 0.09 25 23MYC0407 MY North 56									
23MYC0399 MY North 125 127 2 0.14 188 0.06 38 23MYC0399 MY North 129 130 1 0.05 354 0.08 38 23MYC0400 MY North 24 28 4 0.02 605 0.08 112 23MYC0400 MY North 36 44 8 0.13 420 0.13 82 23MYC0401 GP19 40 56 16 0.09 253 0.05 37 23MYC0401 GP19 72 76 4 0.01 312 0.10 52 23MYC0405 MY North 66 69 3 0.03 392 0.07 62 23MYC0405 MY North 78 79 1 0.02 358 0.08 61 23MYC0405 MY North 82 88 6 0.03 366 0.09 57 23MYC0405 MY North 92 93 1 0.02 355 0.09 57 23MYC0405 MY North 96 99 3 0.09 351 0.07 63 23MYC0405 MY North 63 66 3 0.06 281 0.08 48 23MYC0406 MY North 63 66 3 0.06 281 0.08 48 23MYC0406 MY North 73 74 1 0.03 163 0.05 269 23MYC0406 MY North 108 109 1 0.10 386 0.10 65 23MYC0406 MY North 108 109 1 0.10 386 0.10 65 23MYC0406 MY North 112 113 1 0.10 268 0.08 42 23MYC0406 MY North 112 113 1 0.10 268 0.08 42 23MYC0406 MY North 112 113 1 0.10 268 0.08 42 23MYC0406 MY North 128 133 5 0.02 475 0.09 53 23MYC0406 MY North 144 152 8 0.16 824 0.18 224 0.18 0.25 0.05									
23MYC0400 MY North 129 130 1 0.05 354 0.08 38 23MYC0400 MY North 24 28 4 0.02 605 0.08 112 23MYC0400 MY North 36 44 8 0.13 420 0.13 82 23MYC0401 GP19 40 56 16 0.09 253 0.05 37 23MYC0401 GP19 72 76 4 0.01 312 0.10 52 23MYC0405 MY North 66 69 3 0.03 392 0.07 62 23MYC0405 MY North 78 79 1 0.02 358 0.08 61 23MYC0405 MY North 82 88 6 0.03 366 0.09 57 23MYC0405 MY North 92 93 1 0.02 355 0.09 57 23MYC0405 MY North 96 99 3 0.09 351 0.07 63 23MYC0405 MY North 63 66 3 0.06 281 0.08 48 23MYC0406 MY North 73 74 1 0.03 163 0.05 269 23MYC0406 MY North 75 76 1 0.36 33 0.06 20 23MYC0406 MY North 108 109 1 0.10 386 0.10 65 23MYC0406 MY North 112 113 1 0.10 268 0.08 42 23MYC0406 MY North 113 121 8 0.04 420 0.10 55 23MYC0406 MY North 113 121 8 0.04 420 0.10 55 23MYC0406 MY North 113 121 8 0.04 420 0.10 55 23MYC0406 MY North 118 133 5 0.02 475 0.09 53 23MYC0406 MY North 128 133 5 0.02 475 0.09 53 23MYC0406 MY North 128 133 5 0.02 475 0.09 53 23MYC0406 MY North 180 184 4 0.33 188 0.03 21 23MYC0406 MY North 195 196 1 0.34 1,820 0.33 669 23MYC0406 MY North 195 196 1 0.33 337 0.08 52 23MYC0407 MY North 4 8 4 0.33 335 0.05 39 23MYC0407 MY North 4 8 4 0.05 355 0.06 34 23MYC0407 MY North 4 8 4 0.05 355 0.06 34 23MYC0407 MY North 4 8 4 0.05 355 0.06 34 23MYC0407 MY North 4 8 4 0.05 355 0.06 34 23MYC0407 MY North 56 57 1 0.01 426 0.09 25 23MYC0407 MY North 58 59 1 0.11 301 0.05 30 23MYC0407 MY North 58 59 1 0.11 301 0.05 30 23MYC0407 MY North 58 59 1 0.11 301									
23MYC0400 MY North 24 28 4 0.02 605 0.08 112									
23MYC0400									
23MYCO401 GP19 40 56 16 0.09 253 0.05 37 23MYCO401 GP19 72 76 4 0.01 312 0.10 52 23MYCO405 MY North 66 69 3 0.03 392 0.07 62 23MYCO405 MY North 78 79 1 0.02 358 0.08 61 23MYCO405 MY North 82 88 6 0.03 366 0.09 57 23MYCO405 MY North 92 93 1 0.02 355 0.09 57 23MYCO405 MY North 96 99 3 0.09 351 0.07 63 23MYCO406 MY North 63 66 3 0.06 281 0.08 48 23MYCO406 MY North 73 74 1 0.03 163 0.05 269 23MYCO406 MY North 108 109 1 0.10 386 0.10 65 23MYCO406 MY North 112 113 1 0.10 268 0.08 42 23MYCO406 MY North 112 113 1 0.10 268 0.08 42 23MYCO406 MY North 113 121 8 0.04 420 0.10 55 23MYCO406 MY North 128 133 5 0.02 475 0.09 53 23MYCO406 MY North 144 152 8 0.16 824 0.18 224 23MYCO406 MY North 172 174 2 0.02 573 0.07 44 23MYCO406 MY North 180 184 4 0.33 188 0.03 21 23MYCO406 MY North 180 184 4 0.33 188 0.03 21 23MYCO406 MY North 180 184 4 0.33 188 0.03 21 23MYCO406 MY North 180 184 4 0.33 188 0.03 21 23MYCO406 MY North 180 184 4 0.03 337 0.08 52 23MYCO406 MY North 4 8 4 0.04 422 0.08 22 23MYCO407 MY North 4 8 4 0.04 422 0.08 22 23MYCO407 MY North 4 4 8 4 0.05 355 0.06 34 23MYCO407 MY North 40 44 4 4 0.05 355 0.06 34 23MYCO407 MY North 56 57 1 0.01 426 0.09 25 23MYCO407 MY North 56 57 1 0.01 426 0.09 25 23MYCO407 MY North 58 59 1 0.11 301 0.05 30 23MYCO407 MY North 58 59 1 0.11 301 0.05 30 23MYCO407 MY North 58 59 1 0.11 301 0.05 30 23MYCO407 MY North 58 59 1 0.11 301 0.05 30 23MYCO407 MY North 58 59 1 0.									
23MYC0401 GP19 72 76									
23MYC0405 MY North 78 79 1 0.02 358 0.08 61 23MYC0405 MY North 82 88 6 0.03 366 0.09 57 23MYC0405 MY North 92 93 1 0.02 355 0.09 57 23MYC0405 MY North 92 93 1 0.02 355 0.09 57 23MYC0405 MY North 96 99 3 0.09 351 0.07 63 23MYC0405 MY North 63 66 3 0.09 351 0.07 63 23MYC0406 MY North 63 66 3 0.06 281 0.08 48 23MYC0406 MY North 73 74 1 0.03 163 0.05 269 23MYC0406 MY North 75 76 1 0.36 33 0.06 20 23MYC0406 MY North 108 109 1 0.10 386 0.10 65 23MYC0406 MY North 112 113 1 0.10 268 0.08 42 23MYC0406 MY North 113 121 8 0.04 420 0.10 55 23MYC0406 MY North 113 121 8 0.04 420 0.10 55 23MYC0406 MY North 128 133 5 0.02 475 0.09 53 23MYC0406 MY North 128 133 5 0.02 475 0.09 53 23MYC0406 MY North 144 152 8 0.16 824 0.18 224 1610ding 148 149 1 0.34 1,820 0.33 669 23MYC0406 MY North 172 174 2 0.02 573 0.07 44 23MYC0406 MY North 180 184 4 0.33 188 0.03 21 23MYC0406 MY North 180 184 4 0.33 188 0.03 21 23MYC0406 MY North 180 184 4 0.33 188 0.03 21 23MYC0406 MY North 180 184 4 0.33 188 0.03 21 23MYC0406 MY North 195 196 1 0.03 337 0.08 52 23MYC0406 MY North 4 8 4 0.04 422 0.08 22 23MYC0407 MY North 4 8 4 0.04 422 0.08 22 23MYC0407 MY North 4 8 4 0.04 422 0.08 22 23MYC0407 MY North 4 4 8 4 0.04 422 0.08 22 23MYC0407 MY North 4 4 8 4 0.04 422 0.08 22 23MYC0407 MY North 4 4 8 4 0.04 422 0.08 22 23MYC0407 MY North 4 4 8 4 0.04 422 0.08 22 23MYC0407 MY North 4 4 4 4 0.05 355 0.05 39 23MYC0407 MY North 56 57 1 0.01 426 0.09 25 23MYC0407 MY North 56 57 1 0.01 426 0.09 25 23MYC0407 MY North 56 57 1 0.01 322 0.08 30 23MYC0407 MY North 57 58 1 0.05 355 0.05 39 23MYC0407 MY North 58 59 1 0.01 322 0.08 30 23MYC0407 MY North 58 59 1 0.01 322 0.08 30 23MYC0407 MY North 58 59 1 0.01 322 0.08 30 23MYC0407 MY North 57 76 3 0.04 745 0.17 93 23MYC0407 MY North 58 59 1 0.01 322 0.08 30 23MYC0407 MY North 59 70 70 70 10 0.08 419 0.08 169 16000000000000000000000000000000000									
23MYC0405 MY North 78 79 1 0.02 358 0.08 61									
23MYC0405 MY North 92 93 1 0.02 355 0.09 57 23MYC0405 MY North 96 99 3 0.09 351 0.07 63 23MYC0406 MY North 63 66 3 0.09 351 0.07 63 23MYC0406 MY North 63 66 3 0.09 281 0.08 48 23MYC0406 MY North 73 74 1 0.03 163 0.05 269 23MYC0406 MY North 75 76 1 0.36 33 0.06 20 23MYC0406 MY North 108 109 1 0.10 386 0.10 65 23MYC0406 MY North 112 113 1 0.10 268 0.08 42 23MYC0406 MY North 113 121 8 0.04 420 0.10 55 23MYC0406 MY North 128 133 5 0.02 475 0.09 53 23MYC0406 MY North 128 133 5 0.02 475 0.09 53 23MYC0406 MY North 144 152 8 0.04 420 0.10 55 23MYC0406 MY North 144 152 8 0.02 475 0.09 53 23MYC0406 MY North 144 152 8 0.02 475 0.09 53 23MYC0406 MY North 144 152 8 0.02 475 0.09 53 23MYC0406 MY North 164 172 174 2 0.02 573 0.07 44 23MYC0406 MY North 180 184 4 0.33 188 0.03 21 23MYC0406 MY North 180 184 4 0.33 337 0.08 52 23MYC0406 MY North 180 184 4 0.33 337 0.08 52 23MYC0406 MY North 180 184 4 0.36 217 0.10 37 23MYC0406 MY North 4 8 4 0.04 422 0.08 22 23MYC0407 MY North 4 8 4 0.04 422 0.08 22 23MYC0407 MY North 4 8 4 0.04 422 0.08 22 23MYC0407 MY North 4 4 8 4 0.04 422 0.08 22 23MYC0407 MY North 4 4 8 4 0.05 355 0.06 34 23MYC0407 MY North 4 4 4 0.05 355 0.05 39 23MYC0407 MY North 4 6 48 2 0.03 355 0.05 39 23MYC0407 MY North 56 57 1 0.01 426 0.09 25 23MYC0407 MY North 56 57 1 0.01 426 0.09 25 23MYC0407 MY North 58 59 1 0.11 301 0.05 30 23MYC0407 MY North 58 59 1 0.11 301 0.05 30 23MYC0407 MY North 58 59 1 0.11 301 0.05 30 23MYC0407 MY North 58 59 1 0.11 301 0.05 30 23MYC0407 MY North 58 59 1 0.11 301 0.05 30 23MYC0407 MY North 58 59 1 0.11 301 0.05 30 23MYC0407 MY North 58 59 1 0.11 301 0.05 30 23MYC0407 MY North 58 59 1 0.11 301 0.05 30 23MYC0407 MY North 58 59 1 0.11 301 0.05 30 23MYC0407 MY North 58 59 1 0.11 301 0.05 30 23MYC0407 MY North 62 63 1 0.00 475 0.17 93 23MYC0407 MY North 73 76 3 0.04 745 0.17 93 23MYC0407 MY North 74 70 710 0.08 419 0.08 169 10cluding 101 103 2 0.32 384 0.08 198	23MYC0405	MY North						0.08	
23MYC0405 MY North 96 99 3 0.09 351 0.07 63 23MYC0406 MY North 63 66 3 0.06 281 0.08 48 23MYC0406 MY North 73 74 1 0.03 163 0.05 269 23MYC0406 MY North 75 76 1 0.36 33 0.06 20 23MYC0406 MY North 108 109 1 0.10 386 0.10 65 23MYC0406 MY North 112 113 1 0.10 268 0.08 42 23MYC0406 MY North 113 121 8 0.04 420 0.10 55 23MYC0406 MY North 128 133 5 0.02 475 0.09 53 23MYC0406 MY North 144 152 8 0.16 824 0.18 224 Including 148 149 1 0.34 1,820 0.33 669 23MYC0406 MY North 180 184 4 0.33 188 0.03 21 23MYC0406 MY North 180 184 4 0.33 188 0.03 21 23MYC0406 MY North 195 196 1 0.03 337 0.08 52 23MYC0406 MY North 200 204 4 0.26 217 0.10 37 23MYC0407 MY North 4 8 4 0.04 422 0.08 22 23MYC0407 MY North 4 4 8 4 0.05 355 0.06 34 23MYC0407 MY North 40 44 4 0.05 355 0.06 34 23MYC0407 MY North 40 44 4 0.05 355 0.05 39 23MYC0407 MY North 56 57 1 0.01 426 0.09 25 23MYC0407 MY North 56 57 1 0.01 426 0.09 25 23MYC0407 MY North 56 57 1 0.01 426 0.09 25 23MYC0407 MY North 56 57 1 0.01 426 0.09 25 23MYC0407 MY North 56 57 1 0.01 426 0.09 25 23MYC0407 MY North 58 59 1 0.11 301 0.05 30 23MYC0407 MY North 58 59 1 0.11 301 0.05 30 23MYC0407 MY North 58 59 1 0.11 301 0.05 30 23MYC0407 MY North 58 59 1 0.11 301 0.05 30 23MYC0407 MY North 58 59 1 0.11 301 0.05 30 23MYC0407 MY North 58 59 1 0.11 301 0.05 30 23MYC0407 MY North 57 58 1 0.01 322 0.08 30 23MYC0407 MY North 58 59 1 0.11 301 0.05 30 23MYC0407 MY North 57 58 1 0.01 322 0.08 30 23MYC0407 MY North 58 59 1 0.11 301 0.05 30 23MYC0407 MY North 57 58 1 0.01 322 0.08 30 23MYC0407 MY North 57 58 1 0.01 322 0.08 30 23MYC0407 MY North 57 58 1 0.01 322 0.08 30 23MYC0407 MY North 59 7 107 10 0.08 419 0.08 169 Including 101 103 2 0.32 384 0.08 198		MY North		88	6			0.09	
23MYC0406 MY North 63 66 3 0.06 281 0.08 48 23MYC0406 MY North 73 74 1 0.03 163 0.05 269 23MYC0406 MY North 75 76 1 0.36 33 0.06 20 23MYC0406 MY North 108 109 1 0.10 386 0.10 65 23MYC0406 MY North 112 113 1 0.10 268 0.08 42 23MYC0406 MY North 113 121 8 0.04 420 0.10 55 23MYC0406 MY North 128 133 5 0.02 475 0.09 53 23MYC0406 MY North 144 152 8 0.16 824 0.18 224 13MYC0406 MY North 172 174 2 0.02 573 0.07 44 23MYC0406 MY North 180	23MYC0405	MY North	92	93	1	0.02	355	0.09	57
23MYC0406 MY North 73 74 1 0.03 163 0.05 269 23MYC0406 MY North 75 76 1 0.36 33 0.06 20 23MYC0406 MY North 108 109 1 0.10 386 0.10 65 23MYC0406 MY North 112 113 1 0.10 268 0.08 42 23MYC0406 MY North 113 121 8 0.04 420 0.10 55 23MYC0406 MY North 128 133 5 0.02 475 0.09 53 23MYC0406 MY North 144 152 8 0.16 824 0.18 224 152MYC0406 MY North 172 174 2 0.02 573 0.07 44 23MYC0406 MY North 180 184 4 0.33 188 0.03 21 23MYC0406 MY North 195	23MYC0405	MY North	96	99	3	0.09	351	0.07	63
23MYC0406 MY North 75 76 1 0.36 33 0.06 20 23MYC0406 MY North 108 109 1 0.10 386 0.10 65 23MYC0406 MY North 112 113 1 0.10 268 0.08 42 23MYC0406 MY North 113 121 8 0.04 420 0.10 55 23MYC0406 MY North 128 133 5 0.02 475 0.09 53 23MYC0406 MY North 144 152 8 0.16 824 0.18 224 Including 148 149 1 0.34 1,820 0.33 669 23MYC0406 MY North 172 174 2 0.02 573 0.07 44 23MYC0406 MY North 195 196 1 0.03 337 0.08 52 23MYC0406 MY North 4 8	23MYC0406	MY North	63	66	3	0.06	281	0.08	48
23MYC0406 MY North 108 109 1 0.10 386 0.10 65 23MYC0406 MY North 112 113 1 0.10 268 0.08 42 23MYC0406 MY North 113 121 8 0.04 420 0.10 55 23MYC0406 MY North 128 133 5 0.02 475 0.09 53 23MYC0406 MY North 144 152 8 0.16 824 0.18 224 including 148 149 1 0.34 1,820 0.33 669 23MYC0406 MY North 172 174 2 0.02 573 0.07 44 23MYC0406 MY North 180 184 4 0.33 188 0.03 21 23MYC0406 MY North 195 196 1 0.03 337 0.08 52 23MYC0406 MY North 40 8	23MYC0406	MY North	73	74	1	0.03	163	0.05	269
23MYC0406 MY North 108 109 1 0.10 386 0.10 65 23MYC0406 MY North 112 113 1 0.10 268 0.08 42 23MYC0406 MY North 113 121 8 0.04 420 0.10 55 23MYC0406 MY North 128 133 5 0.02 475 0.09 53 23MYC0406 MY North 144 152 8 0.16 824 0.18 224 including 148 149 1 0.34 1,820 0.33 669 23MYC0406 MY North 172 174 2 0.02 573 0.07 44 23MYC0406 MY North 180 184 4 0.33 188 0.03 21 23MYC0406 MY North 195 196 1 0.03 337 0.08 52 23MYC0406 MY North 40 8	23MYC0406	MY North	75	76	1		33	0.06	20
23MYC0406 MY North 112 113 1 0.10 268 0.08 42 23MYC0406 MY North 113 121 8 0.04 420 0.10 55 23MYC0406 MY North 128 133 5 0.02 475 0.09 53 23MYC0406 MY North 144 152 8 0.16 824 0.18 224 Including 148 149 1 0.34 1,820 0.33 669 23MYC0406 MY North 172 174 2 0.02 573 0.07 44 23MYC0406 MY North 180 184 4 0.33 188 0.03 21 23MYC0406 MY North 195 196 1 0.03 337 0.08 52 23MYC0406 MY North 200 204 4 0.26 217 0.10 37 23MYC0407 MY North 8 40	23MYC0406	MY North	108	109	1			0.10	65
23MYC0406 MY North 113 121 8 0.04 420 0.10 55 23MYC0406 MY North 128 133 5 0.02 475 0.09 53 23MYC0406 MY North 144 152 8 0.16 824 0.18 224 Including 148 149 1 0.34 1,820 0.33 669 23MYC0406 MY North 172 174 2 0.02 573 0.07 44 23MYC0406 MY North 180 184 4 0.33 188 0.03 21 23MYC0406 MY North 195 196 1 0.03 337 0.08 52 23MYC0406 MY North 200 204 4 0.26 217 0.10 37 23MYC0407 MY North 4 8 4 0.04 422 0.08 22 23MYC0407 MY North 40 44									
23MYC0406 MY North 128 133 5 0.02 475 0.09 53 23MYC0406 MY North 144 152 8 0.16 824 0.18 224 Including 148 149 1 0.34 1,820 0.33 669 23MYC0406 MY North 172 174 2 0.02 573 0.07 44 23MYC0406 MY North 180 184 4 0.33 188 0.03 21 23MYC0406 MY North 195 196 1 0.03 337 0.08 52 23MYC0406 MY North 200 204 4 0.26 217 0.10 37 23MYC0407 MY North 8 40 32 0.18 1,275 0.28 79 23MYC0407 MY North 46 48 2 0.05 355 0.06 34 23MYC0407 MY North 56 57									
23MYC0406 MY North Including 144 152 8 0.16 824 0.18 224 23MYC0406 MY North 172 174 2 0.02 573 0.07 44 23MYC0406 MY North 180 184 4 0.33 188 0.03 21 23MYC0406 MY North 195 196 1 0.03 337 0.08 52 23MYC0406 MY North 200 204 4 0.26 217 0.10 37 23MYC0407 MY North 4 8 4 0.04 422 0.08 22 23MYC0407 MY North 8 40 32 0.18 1,275 0.28 79 23MYC0407 MY North 46 48 2 0.03 355 0.06 34 23MYC0407 MY North 56 57 1 0.01 426 0.09 25 23MYC0407 MY North 57 <td>23MYC0406</td> <td></td> <td></td> <td></td> <td></td> <td></td> <td></td> <td></td> <td></td>	23MYC0406								
Including 148 149 1 0.34 1,820 0.33 669	23MYC0406						824	0.18	
23MYC0406 MY North 172 174 2 0.02 573 0.07 44 23MYC0406 MY North 180 184 4 0.33 188 0.03 21 23MYC0406 MY North 195 196 1 0.03 337 0.08 52 23MYC0406 MY North 200 204 4 0.26 217 0.10 37 23MYC0407 MY North 4 8 4 0.04 422 0.08 22 23MYC0407 MY North 8 40 32 0.18 1,275 0.28 79 23MYC0407 MY North 40 44 4 0.05 355 0.06 34 23MYC0407 MY North 46 48 2 0.03 355 0.05 39 23MYC0407 MY North 56 57 1 0.01 426 0.09 25 23MYC0407 MY North 58 <t< td=""><td></td><td>Including</td><td>148</td><td>149</td><td></td><td>0.34</td><td>1,820</td><td>0.33</td><td>669</td></t<>		Including	148	149		0.34	1,820	0.33	669
23MYC0406 MY North 180 184 4 0.33 188 0.03 21 23MYC0406 MY North 195 196 1 0.03 337 0.08 52 23MYC0406 MY North 200 204 4 0.26 217 0.10 37 23MYC0407 MY North 4 8 4 0.04 422 0.08 22 23MYC0407 MY North 8 40 32 0.18 1,275 0.28 79 23MYC0407 MY North 40 44 4 0.05 355 0.06 34 23MYC0407 MY North 46 48 2 0.03 355 0.05 39 23MYC0407 MY North 56 57 1 0.01 426 0.09 25 23MYC0407 MY North 58 59 1 0.11 301 0.05 30 23MYC0407 MY North 62	23MYC0406			174				0.07	
23MYC0406 MY North 195 196 1 0.03 337 0.08 52 23MYC0406 MY North 200 204 4 0.26 217 0.10 37 23MYC0407 MY North 4 8 4 0.04 422 0.08 22 23MYC0407 MY North 8 40 32 0.18 1,275 0.28 79 23MYC0407 MY North 40 44 4 0.05 355 0.06 34 23MYC0407 MY North 46 48 2 0.03 355 0.05 39 23MYC0407 MY North 56 57 1 0.01 426 0.09 25 23MYC0407 MY North 58 59 1 0.11 301 0.05 30 23MYC0407 MY North 62 63 1 0.01 322 0.08 30 23MYC0407 MY North 73 76	23MYC0406	MY North	180	184		0.33	188	0.03	21
23MYC0406 MY North 200 204 4 0.26 217 0.10 37 23MYC0407 MY North 4 8 4 0.04 422 0.08 22 23MYC0407 MY North 8 40 32 0.18 1,275 0.28 79 23MYC0407 MY North 40 44 4 0.05 355 0.06 34 23MYC0407 MY North 46 48 2 0.03 355 0.05 39 23MYC0407 MY North 56 57 1 0.01 426 0.09 25 23MYC0407 MY North 57 58 1 0.59 177 0.06 39 23MYC0407 MY North 58 59 1 0.11 301 0.05 30 23MYC0407 MY North 62 63 1 0.01 322 0.08 30 23MYC0407 MY North 73 76 </td <td>23MYC0406</td> <td>MY North</td> <td>195</td> <td>196</td> <td></td> <td>0.03</td> <td>337</td> <td>0.08</td> <td></td>	23MYC0406	MY North	195	196		0.03	337	0.08	
23MYC0407 MY North 4 8 4 0.04 422 0.08 22 23MYC0407 MY North 8 40 32 0.18 1,275 0.28 79 23MYC0407 MY North 40 44 4 0.05 355 0.06 34 23MYC0407 MY North 46 48 2 0.03 355 0.05 39 23MYC0407 MY North 56 57 1 0.01 426 0.09 25 23MYC0407 MY North 57 58 1 0.59 177 0.06 39 23MYC0407 MY North 58 59 1 0.11 301 0.05 30 23MYC0407 MY North 62 63 1 0.01 322 0.08 30 23MYC0407 MY North 73 76 3 0.04 745 0.17 93 23MYC0407 MY North 97 107 <td>23MYC0406</td> <td>MY North</td> <td>200</td> <td>204</td> <td></td> <td></td> <td></td> <td>0.10</td> <td></td>	23MYC0406	MY North	200	204				0.10	
23MYC0407 MY North 40 44 4 0.05 355 0.06 34 23MYC0407 MY North 46 48 2 0.03 355 0.05 39 23MYC0407 MY North 56 57 1 0.01 426 0.09 25 23MYC0407 MY North 57 58 1 0.59 177 0.06 39 23MYC0407 MY North 58 59 1 0.11 301 0.05 30 23MYC0407 MY North 62 63 1 0.01 322 0.08 30 23MYC0407 MY North 73 76 3 0.04 745 0.17 93 23MYC0407 MY North 97 107 10 0.08 419 0.08 169 Including 101 103 2 0.32 384 0.08 198	23MYC0407	MY North		8		0.04	422	0.08	
23MYC0407 MY North 40 44 4 0.05 355 0.06 34 23MYC0407 MY North 46 48 2 0.03 355 0.05 39 23MYC0407 MY North 56 57 1 0.01 426 0.09 25 23MYC0407 MY North 57 58 1 0.59 177 0.06 39 23MYC0407 MY North 58 59 1 0.11 301 0.05 30 23MYC0407 MY North 62 63 1 0.01 322 0.08 30 23MYC0407 MY North 73 76 3 0.04 745 0.17 93 23MYC0407 MY North 97 107 10 0.08 419 0.08 169 Including 101 103 2 0.32 384 0.08 198	23MYC0407	MY North	8	40	32	0.18	1,275	0.28	79
23MYC0407 MY North 46 48 2 0.03 355 0.05 39 23MYC0407 MY North 56 57 1 0.01 426 0.09 25 23MYC0407 MY North 57 58 1 0.59 177 0.06 39 23MYC0407 MY North 58 59 1 0.11 301 0.05 30 23MYC0407 MY North 62 63 1 0.01 322 0.08 30 23MYC0407 MY North 73 76 3 0.04 745 0.17 93 23MYC0407 MY North 97 107 10 0.08 419 0.08 169 Including 101 103 2 0.32 384 0.08 198	23MYC0407	MY North	40	44	4	0.05	355	0.06	
23MYC0407 MY North 57 58 1 0.59 177 0.06 39 23MYC0407 MY North 58 59 1 0.11 301 0.05 30 23MYC0407 MY North 62 63 1 0.01 322 0.08 30 23MYC0407 MY North 73 76 3 0.04 745 0.17 93 23MYC0407 MY North 97 107 10 0.08 419 0.08 169 Including 101 103 2 0.32 384 0.08 198	23MYC0407	MY North	46	48		0.03	355	0.05	39
23MYC0407 MY North 57 58 1 0.59 177 0.06 39 23MYC0407 MY North 58 59 1 0.11 301 0.05 30 23MYC0407 MY North 62 63 1 0.01 322 0.08 30 23MYC0407 MY North 73 76 3 0.04 745 0.17 93 23MYC0407 MY North 97 107 10 0.08 419 0.08 169 Including 101 103 2 0.32 384 0.08 198	23MYC0407	MY North						0.09	
23MYC0407 MY North 58 59 1 0.11 301 0.05 30 23MYC0407 MY North 62 63 1 0.01 322 0.08 30 23MYC0407 MY North 73 76 3 0.04 745 0.17 93 23MYC0407 MY North 97 107 10 0.08 419 0.08 169 Including 101 103 2 0.32 384 0.08 198	23MYC0407	MY North	57	58			177	0.06	39
23MYC0407 MY North 62 63 1 0.01 322 0.08 30 23MYC0407 MY North 73 76 3 0.04 745 0.17 93 23MYC0407 MY North 97 107 10 0.08 419 0.08 169 Including 101 103 2 0.32 384 0.08 198	23MYC0407	MY North				0.11	301	0.05	
23MYC0407 MY North 73 76 3 0.04 745 0.17 93 23MYC0407 MY North 97 107 10 0.08 419 0.08 169 Including 101 103 2 0.32 384 0.08 198	23MYC0407	MY North	62	63		0.01	322	0.08	30
Including 101 103 2 0.32 384 0.08 198	23MYC0407	MY North			3	0.04	745	0.17	93
Including 101 103 2 0.32 384 0.08 198	23MYC0407	MY North	97	107	10	0.08	419	0.08	169
		Including	101	103		0.32	384	0.08	
	23MYC0407	MY North	119	120	1	0.00	317	0.06	53

Hole ID	Prospect	From (m)	To (m)	Interval (m)	Gold (g/t)	Copper (ppm)	Silver (g/t)	Cobalt (ppm)
23MYC0408	MY North	4	24	20	0.02	404	0.04	29
23MYC0408	MY North	32	36	4	0.08	147	0.04	77
23MYC0408	MY North	62	63	1	0.16	227	0.07	10
23MYC0408	MY North	76	84	8	0.28	40	0.07	15
23MYC0408	MY North	94	96	2	0.01	657	0.16	55
23MYC0409	MY North	24	28	4	0.09	195	0.03	116
23MYC0409	MY North	40	42	2	0.21	1,014	0.08	114
23MYC0409	MY North	51	53	2	0.47	1,052	0.15	50
23MYC0409	MY North	57	58	1	0.08	839	0.10	221
23MYC0409	MY North	64	66	2	0.12	316	0.05	66
23MYC0409	MY North	70	72	2	0.14	298	0.05	44
23MYC0409	MY North	75	78	3	0.10	394	0.07	46
23MYC0409	MY North	80	81	1	0.12	210	0.05	26
23MYC0409	MY North	83	84	1	0.16	142	0.04	19
23MYC0409	MY North	85	86	1	0.10	165	0.03	27
23MYC0409	MY North	90	91	1	0.07	522	0.07	79
23MYC0409	MY North	95	97	2	0.11	542	0.08	49
23MYC0409	MY North	116	136	20	0.05	482	0.07	71
23MYC0409	MY North	172	180	8	0.94	79	0.06	17
23MYC0410	MY North	91	92	1	0.02	2,350	0.37	257
23MYC0410	MY North	102	160	58	0.06	734	0.13	101
	Including	104	119	15	0.04	1,825	0.25	234
	Including	134	145	11	0.15	553	0.16	82
	Including	150	151	1	0.32	241	0.08	77
	Including	157	158	1	0.13	461	0.08	78
23MYC0411	MY North	96	100	4	0.01	329	0.07	56
23MYC0412	MY North	140	144	4	0.14	103	0.04	11
23MYC0412	MY North	168	172	4	0.05	174	0.04	13
23MYC0412	MY North	195	224	29	0.08	479	0.12	150
23MYC0412	MY North	242	243	1	0.01	611	0.11	45
23MYC0412	MY North	281	282	1	0.01	415	0.09	27
23MYC0413	MY North	28	32	4	0.07	41	0.01	41
23MYC0413	MY North	36	40	4	0.08	153	0.01	39
23MYC0413	MY North	120	129	9	0.15	287	0.07	25
23MYC0413	MY North	129	130	1	0.05	536	0.10	68
23MYC0413	MY North	140	145	5	0.04	417	0.14	46
23MYC0413	MY North	180	184	4	0.08	78	0.08	13
23MYC0414	MY North	36	40	4	0.06	43	0.02	12
23MYC0414	MY North	48	52	4	0.07	88	0.05	9
23MYC0414	MY North	198	204	6	0.06	401	0.10	45
23MYC0414	MY North	245	246	1	0.11	147	0.05	20
23MYC0417	Chicane	60	76	16	0.08	155	0.07	67
23MYC0417	Chicane	181	182	1	0.01	245	0.03	314
23MYC0417	Chicane	182	184	2	0.34	249	0.04	874
23MYC0417	Chicane	201	204	3	0.07	357	0.06	139

^{*}MY = Minyari

Notes: Table 2 intersections are length-weighted assay intervals reported using the following criteria:

Intersection Interval = Nominal cut-off grade scenarios:

- ≥ 0.10 ppm (g/t) gold; and/or
- ≥ 300 ppm (0.03%) copper; and/or
- \geq 0.5 ppm (g/t) silver; and/or
- ≥ 200 ppm (0.02%) Cobalt
- No top-cutting has been applied to these individual assay intervals
- Intersections are down hole lengths, true widths not known with certainty, refer to JORC Table 1 Section 2

Table 2: Minyari Dome Project – Drill Hole Collar Locations (MGA Zone 51/GDA 20)

Hole ID	Target	Hole Type	Northing (m)	Easting (m)	RL (m)	Hole Depth (m)	Azimuth (°)	Dip (°)	Assay Status
23MYC0375	GEO-01	RC	7,633,699	424,014	278	180	238	-61	Received
23MYC0376	GEO-01	RC	7,633,750	424,095	278	198	237	-60	Received
23MYC0377	GEO-01	RC	7,633,735	423,870	277	180	237	-59	Received
23MYC0378	GEO-01	RC	7,633,788	423,955	278	198	237	-60	Received
23MYC0379	GEO-01	RC	7,633,841	424,041	278	192	237	-61	Received
23MYC0380	GEO-01	RC	7,633,803	423,800	277	138	238	-61	Received
23MYC0381	GEO-01	RC	7,633,858	423,888	278	210	238	-61	Received
23MYC0382	GEO-01	RC	7,633,911	423,972	278	180	239	-61	Received
23MYC0383	GEO-01	RC	7,633,865	423,713	276	138	237	-61	Received
23MYC0384	GEO-01	RC	7,633,920	423,800	277	180	238	-61	Received
23MYC0385	GEO-01	RC	7,633,973	423,882	278	150	238	-60	Received
23MYC0386	GEO-01	RC	7,633,923	423,613	276	132	238	-60	Received
23MYC0387	GEO-01	RC	7,633,978	423,701	277	180	238	-61	Received
23MYC0388	GEO-01	RC	7,633,640	423,697	276	138	340	-61	Received
23MYC0389	GEO-01	RC	7,633,588	423,737	276	150	329	-61	Received
23MYC0390	GEO-01	RC	7,633,523	423,774	276	162	329	-61	Received
23MYC0391	GEO-01	RC	7,633,608	423,840	276	150	330	-61	Received
23MYC0392	GEO-01	RC	7,633,558	423,869	276	120	339	-60	Received
23MYC0393	GEO-01	RC	7,633,579	424,196	278	126	237	-61	Received
23MYC0394	MY Plunge	RC	7,635,945	422,975	274	204	202	-71	Received
23MYC0395	MY North	RC	7,636,074	422,809	274	132	238	-60	Received
23MYC0396	MY Plunge	RC	7,635,994	422,962	274	408	238	-71	Received
23MYC0397	MY North	RC	7,636,201	422,817	274	300	239	-60	Received
23MYC0398	MY North	RC	7,636,101	422,857	274	224	237	-61	Received
23MYC0399	MY North	RC	7,636,042	422,855	274	132	238	-60	Received
23MYC0400	MY North	RC	7,635,994	422,869	274	102	237	-60	Received
23MYC0401	GP19	RC	7,636,390	422,506	269	90	237	-62	Received
23MYC0402	GP19	RC	7,636,425	422,557	269	90	237	-61	Received
23MYC0403	GP30	RC	7,636,321	422,830	272	156	239	-61	Received
23MYC0404	GP30	RC	7,636,335	422,945	272	102	238	-60	Received
23MYC0405	MY North	RC	7,636,013	422,906	274	120	238	-61	Received
23MYC0406	MY North	RC	7,636,055	422,881	274	216	238	-61	Received
23MYC0407	MY North	RC	7,636,023	422,829	274	132	240	-60	Received
23MYC0408	MY North	RC	7,636,054	422,784	274	114	238	-60	Received
23MYC0409	MY North	RC	7,636,082	422,827	274	180	238	-61	Received
23MYC0410	MY North	RC	7,636,174	422,782	274	210	238	-59	Received
23MYC0411	MY North	RC	7,636,204	422,729	273	150	238	-60	Received
23MYC0412	MY North	RC	7,636,229	422,776	273	288	238	-61	Received
23MYC0413	MY North	RC	7,636,283	422,681	272	204	239	-61	Received
23MYC0414	MY North	RC	7,636,312	422,722	272	300	240	-61	Received
23MYC0415	East Flank	RC	7,635,224	423,430	277	90	237	-66	Received
23MYC0416	East Flank	RC	7,635,270	423,504	277	90	238	-66	Received
23MYC0417	Chicane	RC	7,634,994	422,549	275	210	90	-61	Received

Notes: Drill Hole Collar Table - Refer to JORC Table 1 Section 1 for full drill hole information; including drill technique, sampling, and analytical technique/s.

ANTIPA MINERALS LTD - MINYARI DOME PROJECT - 2023 Phase 1 Reverse Circulation Drill Programme

JORC Code 2012 Edition: Table 1 - Section 1 Sampling Techniques and Data (Criteria in this section shall apply to all succeeding sections)

Criteria	JORC Code explanation	Commentary
Sampling techniques	 Nature and quality of sampling (e.g. cut channels, random chips, or specific specialised industry standard measurement tools appropriate to the minerals under investigation, such as down hole gamma sondes, or handheld XRF instruments, etc). These examples should not be taken as limiting the broad meaning of sampling. Include reference to measures taken to ensure sample representivity and the appropriate calibration of any measurement tools or systems used. Aspects of the determination of mineralisation that are Material to the Public Report. In cases where 'industry standard' work has been done this would be relatively simple (e.g. 'reverse circulation drilling was used to obtain 1 m samples from which 3 kg was pulverised to produce a 30 g charge for fire assay'). In other cases more explanation may be required, such as where there is coarse gold that has inherent sampling problems. Unusual commodities or mineralisation types (e.g. submarine nodules) may warrant disclosure of detailed information. 	 The Minyari North prospect and Minyari Dome greenfield targets have been sampled by a total of 43 reverse circulation (RC) drill holes for a total of 7,346m, with an average downhole depth of 171m. Laboratory assay results have been received for all drill holes. Reverse Circulation Sampling RC Sampling was carried out under Antipa protocols and QAQC procedures as per industry best practice. All RC samples were drilled using a 140mm diameter face sampling hammer with samples taken on one metre intervals. For greenfield / general exploration drill programmes, two to four metre composite samples are taken using the "spear" sample method to generate a 3kg sample for laboratory analysis. For intervals of obvious visual mineralisation, or for Mineral Resource definition drill programmes, individual (one) metre samples are collected in the field providing a 3kg sample for laboratory analysis. If warranted on the based on anomalous laboratory assay results for (2 to 4m) composite samples, additional individual (one) metre samples may also be collected and submitted for laboratory analysis.
Drilling techniques	Drill type (e.g. core, reverse circulation, open-hole hammer, rotary air blast, auger, Bangka, sonic, etc) and details (e.g. core diameter, triple or standard tube, depth of diamond	All Phase 1 drill holes were completed using 140mm RC face sampling hammer drill bit from surface to total drill

Criteria	JORC Code explanation	Commentary
	tails, face-sampling bit or other type, whether core is oriented and if so, by what method, etc).	hole depths of between 90m to 408m.
Drill sample recovery	 Method of recording and assessing core and chip sample recoveries and results assessed. Measures taken to maximise sample recovery and ensure representative nature of the samples. Whether a relationship exists between sample recovery and grade and whether sample bias may have occurred due to preferential loss/gain of fine/coarse material. 	 RC sample recovery was recorded via visual estimation of sample volume, typically ranging from 90% to 100%, with only very occasional samples with less than 70% recovery. RC sample recovery was maximized by endeavoring to maintain dry drilling conditions as much as practicable; the majority of RC samples were dry. All samples were split using a rig-mounted cone splitter. Adjustments were made to ensure representative 2 to 3 kg sample were collected. Relationships between recovery and grade are not evident and are not expected given the generally excellent and consistently high sample recovery.
Logging	 Whether core and chip samples have been geologically and geotechnically logged to a level of detail to support appropriate Mineral Resource estimation, mining studies and metallurgical studies. Whether logging is qualitative or quantitative in nature. Core (or costean, channel, etc) photography. The total length and percentage of the relevant intersections logged. 	 Geological logging of all RC sample intervals was carried out recording colour, weathering, lithology, mineralogy, alteration, veining and sulphides. Logging includes both qualitative and quantitative components. Logging was completed for 100% of all drill holes. All RC sample intervals were measured for magnetic susceptibility using a handheld Magnetic Susceptibility meter. A total of 7,346 metres of drill chip from one metre intervals were logged.
Sub-sampling techniques and sample preparation	 If core, whether cut or sawn and whether quarter, half or all core taken. If non-core, whether riffled, tube sampled, rotary split, etc and whether sampled wet or dry. For all sample types, the nature, quality and appropriateness of the sample preparation technique. 	 RC samples for all drill holes were drilled using a 140mm diameter face sampling hammer. Samples were collected as 1m splits from the rig mounted cone splitter. The majority of the samples were dry. Individual (one) metre (2 to 3kg) samples or two to four

Criteria	JORC Code explanation	Commentary
	 Quality control procedures adopted for all sub-sampling stages to maximise representivity of samples. Measures taken to ensure that the sampling is representative of the in situ material collected, including for instance results for field duplicate/second-half sampling. Whether sample sizes are appropriate to the grain size of the material being sampled. 	 metre composite samples (2 to 3kg) were submitted for laboratory analysis. Each sample was pulverised at the laboratory to produce material for assay. Sample preparation was carried out at ALS using industry standard crush and/or pulverizing techniques. Preparation includes over drying and pulverizing of the entire sample using Essa LM5 grinding mill to a grid size of 85% passing 75 μm. Field duplicate samples were collected for all RC drill holes. The sample sizes are considered appropriate for the style
		of mineralisation across the Minyari Dome Project.
Quality of assay data and laboratory tests	 The nature, quality and appropriateness of the assaying and laboratory procedures used and whether the technique is considered partial or total. For geophysical tools, spectrometers, handheld XRF instruments, etc, the parameters used in determining the analysis including instrument make and model, reading times, calibrations factors applied and their derivation, etc. Nature of quality control procedures adopted (e.g. standards, blanks, duplicates, external laboratory checks) and whether acceptable levels of accuracy (i.e. lack of bias) and precision have been established. 	 All drill samples were submitted to ALS in Perth for laboratory preparation and analysis. All samples were dried, crushed, pulverised and split to produce a sub–sample for laboratory analysis. Each sub-sample is digested and refluxed with hydrofluoric, nitric, hydrochloric and perchloric acids ("four acid digest"). This digest is considered to approach a total dissolution for most minerals. Analytical analysis is performed using a combination of ICP-AES and ICP-MS. (Ag, Al, As, Ba, Be, Bi, Ca, Cd, Ce, Co, Cr, Cu, Fe, K, La, Li, Mg, Mn, Mo, Na, Ni, P, Pb, S, Sb, Sc, Sn, Sr, Te, Ti, Tl, V, W and Zn). A lead collection fire assay on a 50g sample with Atomic Absorption Spectroscopy undertaken to determine gold content with a detection limit of 0.01ppm. Additional ore-grade analysis was performed as required for other elements reporting out of range. Field QC procedures involve the use of commercial certified reference material (CRM) for assay standards and blanks. Standards are inserted every 25 samples. The grade of the inserted standard is not revealed to the laboratory. Field duplicates/repeat QC samples was utilised during the drilling programme with nominally 1 in 30 duplicate samples submitted for laboratory assay for each drill hole,

Criteria	JORC Code explanation	Commentary
		 with additional duplicate samples submitted in mineralized zones. Inter laboratory cross-checks analysis programmes have not been conducted at this stage. In addition to Antipa supplied CRM's, ALS includes in each sample batch assayed certified reference materials, blanks and up to 10% replicates. If necessary, selected anomalous samples are re-digested and analysed to confirm results.
Verification of sampling and assaying	 The verification of significant intersections by either independent or alternative company personnel. The use of twinned holes. Documentation of primary data, data entry procedures, data verification, data storage (physical and electronic) protocols. Discuss any adjustment to assay data. 	 Significant drill intersections have been visually verified by multiple members of the Antipa geology team, including the Managing Director. All logging is entered directly into a notebook computer using the Antipa Proprietary Logging System which is based on Microsoft Excel. The logging system uses standard look up tables that does not allow invalid logging codes to be entered. Further data validation is carried out during upload to Antipa's master SQL database. No adjustments or calibrations have been made to any laboratory assay data collected.
Location of data points	 Accuracy and quality of surveys used to locate drill holes (collar and down-hole surveys), trenches, mine workings and other locations used in Mineral Resource estimation. Specification of the grid system used. Quality and adequacy of topographic control. 	 km = kilometre; m = metre; mm = millimetre. Drill hole collar locations have been surveyed using a differential GPS with a stated accuracy of +/- 0.5m. The drilling co-ordinates are all in GDA20 MGA Zone 51 coordinates. The Company has adopted and referenced one specific local grid across the Minyari Dome region ("Minyari" Local Grid) which is defined below. References in the text and the Minyari deposit diagrams are all in this specific Minyari Local Grid. Minyari Local Grid 2-Point Transformation Data:

Criteria	JORC Code explanation	Commentary
		 Minyari Local Grid 47,400m east is 421,462.154m east in GDA94 / MGA Zone 51; Minyari Local Grid 99,000m north is 7,632,467.588 m north in GDA94 / MGA Zone 51; Minyari Local Grid 47,400m east is 414,078.609m east in GDA94 / MGA Zone 51; Minyari Local Grid 113,000m north is 7,644,356.108m north in GDA94 / MGA Zone 51; Minyari Local Grid North (360°) is equal to 328.2° in GDA94 / MGA Zone 51; Minyari Local Grid elevation is equal to GDA20 / MGA Zone 51. The topographic surface has been compiled using the drill hole collar coordinates and drone survey surface elevation values. Surveys were completed upon hole completion using a Reflex Gyro downhole survey instrument. Surveys were checked by the supervising Geologist for consistency. If required, readings were re-surveyed or smoothed in the database if unreliable azimuth readings were apparent. Survey details included drill hole dip (±0.25° accuracy) and drill hole azimuth (±0.35° accuracy), Total Magnetic field and temperature.
Data spacing and distribution	 Data spacing for reporting of Exploration Results. Whether the data spacing and distribution is sufficient to establish the degree of geological and grade continuity appropriate for the Mineral Resource and Ore Reserve estimation procedure(s) and classifications applied. Whether sample compositing has been applied. 	 Greenfields drill hole collar locations are generally drilled on a range of hole spacings testing geophysical (e.g. Induced Polarisation, magnetic, electromagnetic) and/or soil geochemical targets and/or air core geochemical anomalies. At the Minyari North prospect, the nominal drill hole spacing is across multiple east-west local 'Minyari grid' sections spaced 50m apart with an average drill hole spacing on each section of 50m (range 20 to 50m).

Criteria	JORC Code explanation	Commentary
		 The section spacing at the Minyari North prospect is considered sufficient to establish the degree of geological and grade continuity to support a Mineral Resource Estimate if required. Greenfields targets drill hole spacing and/or number of drill holes is insufficient to be able to establish the degree of geological and mineralisation continuity to support a Mineral Resource Estimate. For example, at the GEO-01 air core target the 2023 Phase 1 RC drill holes were drilled on a broad 100m by 100m grid spacing (19 holes in total). Reported RC intersections were aggregated using downhole length weighting of consecutive drill hole sample laboratory assay results.
Orientation of data in relation to geological structure	 Whether the orientation of sampling achieves unbiased sampling of possible structures and the extent to which this is known, considering the deposit type. If the relationship between the drilling orientation and the orientation of key mineralised structures is considered to have introduced a sampling bias, this should be assessed and reported if material. 	 The location and orientation of the Minyari Dome Project drilling is appropriate given the strike, dip and morphology of the mineralisation. The Minyari North prospect drill holes are typically angled towards local grid west to be perpendicular to the strike of both the dominant mineralisation trend, and at a suitable angle to the dip of the dominant mineralisation. A number of local grid north dipping drill holes were also completed. No consistent and/or material sampling bias resulting from a structural orientation has been identified at Minyari Dome at this stage; however, folding and multiple vein directions have been recorded via surface mapping and (orientated) diamond core.
Sample security	The measures taken to ensure sample security.	 Chain of sample custody is managed by Antipa to ensure appropriate levels of sample security. Samples are stored on site and delivered by Antipa or their representatives to Port Hedland and subsequently by Toll Ipec Transport from Port Hedland to the assay laboratory

Criteria	JORC Code explanation	Commentary
Audits or reviews	The results of any audits or reviews of sampling techniques and data.	 in Perth. Sampling techniques and procedures are regularly reviewed internally, as is the data. Consultants Snowden, during completion of the 2013 Calibre Mineral Resource estimate, undertook a desktop review of the Company's sampling techniques and data
		management and found them to be consistent with industry standards.

ANTIPA MINERALS LTD - MINYARI DOME PROJECT – 2023 Reverse Circulation Drill Programme

Section 2 – Reporting of Exploration Results (Criteria listed in the preceding section also apply to this section)

Criteria	JORC Code explanation	Commentary
Mineral tenement and land tenure status	 Type, reference name/number, location and ownership including agreements or material issues with third parties such as joint ventures, partnerships, overriding royalties, native title interests, historical sites, wilderness or national park and environmental settings. The security of the tenure held at the time of reporting along with any known impediments to obtaining a licence to operate in the area. 	 Antipa Minerals Ltd has the interests described below covering a total area of 726.4km², collectively known as the Minyari Dome Project, for the following Western Australia DMIRS granted Exploration Licences: E45/3918 = 100% of 29 graticular blocks covering a southern region of the licence being 92.8km²; E45/3919 = 100% of 15 graticular blocks covering the northernmost region of the licence being 48.0km²; E45/4618 = 100% of licence being 3.2km²; E45/5079 = 100% of licence being 28.8km²; E45/5147 = 100% of licence being 236.8km²; E45/5655 = 100% of licence being 3.2km²; E45/5670 = 100% of licence being 3.2km²; E45/5671 = 100% of licence being 3.2km²; Antipa Minerals Ltd's interests in the Exploration Licences detailed above are not subject to any third party Farm-in or Joint Venture agreements. A 1.5% net smelter royalty is payable to Newcrest Mining Ltd on the sale of all metals on Exploration Licences E45/4812, E45/5079, E45/5147, and E45/148. A 1.0% net smelter royalty is payable to Sandstorm Gold Ltd on the sale of all metals (excluding uranium) on Exploration Licences E45/3918 and E45/3919. A Split Commodity Agreement exists with Paladin Energy whereby it owns the rights to uranium on Exploration Licences E45/3918 and E45/3919.

Criteria	JORC Code explanation	Commentary
		 The Minyari, WACA, Minyari South and Sundown Mineral Resources are located wholly within Exploration Licence E45/3919. These tenements are contained completely within land where the Martu People have been determined to hold Native Title rights. To the Company's knowledge no historical or environmentally sensitive sites have been identified in the area being actively explored and reported herein. The tenements are in good standing and no known impediments exist.
Exploration done by other parties	Acknowledgment and appraisal of exploration by other parties.	 The Minyari and WACA deposits were greenfield discoveries by the Western Mining Corporation Ltd during the early 1980's. Exploration of the Minyari Dome region has involved the following companies: Western Mining Corporation Ltd (1980 to 1983); Newmont Holdings Pty Ltd (1984 to 1990); MIM Exploration Pty Ltd (1990 to 1991); Newcrest Mining Limited (1991 to 2015); and Antipa Minerals Ltd (2016 onwards).
Geology	Deposit type, geological setting and style of mineralisation.	 The geological setting is Paterson Province Proterozoic aged meta-sediment hosted hydrothermal shear, fault and strata/contact controlled precious and/or base metal mineralisation which is typically sulphide bearing. The Paterson Province is a low grade metamorphic terrane but local hydrothermal alteration and/or contact metamorphic mineral assemblages and styles are indicative of a moderate to high-temperature local environment. The mineralisation in the region is interpreted to be intrusion related. Typical mineralisation styles include vein, stockwork, breccia and skarns.
Drill hole Information	A summary of all information material to the understanding	A summary of all available information material to the

Criteria	JORC Code explanation	Commentary
	of the exploration results including a tabulation of the following information for all Material drill holes: easting and northing of the drill hole collar elevation or RL (Reduced Level – elevation above sea level in metres) of the drill hole collar dip and azimuth of the hole down hole length and interception depth hole length. If the exclusion of this information is justified on the basis that the information is not Material and this exclusion does not detract from the understanding of the report, the Competent Person should clearly explain why this is the case.	understanding of the Minyari Dome region exploration results can be found in previous WA DMIRS publicly available reports. • All the various technical Minyari Dome region exploration reports are publicly accessible via the DMIRS' online WAMEX system. • The specific WAMEX and other reports related to the exploration information the subject of this public disclosure have been referenced in previous public reports.
Data aggregation methods	 In reporting Exploration Results, weighting averaging techniques, maximum and/or minimum grade truncations (e.g. cutting of high grades) and cut-off grades are usually Material and should be stated. Where aggregate intercepts incorporate short lengths of high grade results and longer lengths of low grade results, the procedure used for such aggregation should be stated and some typical examples of such aggregations should be shown in detail. The assumptions used for any reporting of metal equivalent values should be clearly stated. 	 For RC drill hole intersections consisting of more than one sample the reported intersections were aggregated using downhole length weighting of consecutive drill hole sample laboratory assay results. No top-cuts to gold, copper, silver, or cobalt have been applied (unless specified otherwise). A nominal 0.10 g/t gold, 300 ppm copper, 0.5 g/t silver and 200 ppm cobalt lower cut-off grades have been applied during data aggregation of drill results. Higher grade intervals of mineralisation internal to broader zones of mineralisation are reported as included intervals. Metal equivalence has not been used in the reporting of these drill intersections.
Relationship between mineralisation widths and intercept lengths	 These relationships are particularly important in the reporting of Exploration Results. If the geometry of the mineralisation with respect to the drill hole angle is known, its nature should be reported. If it is not known and only the down hole lengths are reported, there should be a clear statement to this effect (e.g. 'down hole length, true width not known'). 	 The drill section spacing and sampling, at this stage, is insufficient to establish the geometrical relationships between the drill holes and any mineralised structures. Therefore, at this stage the reported intersection lengths are down hole in nature and the true width, which will be dependent on the local mineralisation geometry/setting, is not known. Mineralisation at the various greenfield prospects across

Criteria	JORC Code explanation	Commentary
		the Minyari Dome Project consist of meta-sediment hosted plus lesser mafic and felsic intrusion hosted intrusion related hydrothermal alteration, breccia and vein style gold-copper-silver-cobalt mineralisation. Based on limited drilling information, mineralisation at these prospects is interpreted to be generally steeply dipping and striking between approximately 320° to 350°. Mineralisation plunges at these prospects is under review. The Minyari North mineralisation exhibits a similar plunge to the Minyari deposit, with mineralisation striking northwest and is interpreted to be steeply dipping.
Diagrams	Appropriate maps and sections (with scales) and tabulations of intercepts should be included for any significant discovery being reported These should include, but not be limited to a plan view of drill hole collar locations and appropriate sectional views.	 All appropriate maps and sections (with scales) and tabulations of intercepts have been publicly reported or can sometimes be found in previous WA DMIRS WAMEX publicly available reports. Antipa Minerals Ltd publicly disclosed reports provide maps and sections (with scales) and tabulations of intercepts generated by the Company since 2011; these reports are all available to view on www.asx.com.au and www.asx.com.au.
Balanced reporting	Where comprehensive reporting of all Exploration Results is not practicable, representative reporting of both low and high grades and/or widths should be practiced to avoid misleading reporting of Exploration Results.	All significant results are reported or can sometimes be found in previous WA DMIRS WAMEX publicly available reports.
Other substantive exploration data	Other exploration data, if meaningful and material, should be reported including (but not limited to): geological observations; geophysical survey results; geochemical survey results; bulk samples – size and method of treatment; metallurgical test results; bulk density, groundwater, geotechnical and rock characteristics; potential deleterious or contaminating substances.	 All meaningful and material information has been included in the body of the text or can sometimes be found in previous WA DMIRS WAMEX publicly available reports. The details of the Minyari Dome region historic Induced Polarisation (IP) survey, including IP Chargeability and resistivity anomalies, can be found in WA DMIRS publicly available WAMEX reports A81227 (2008), A86106 (2009) and A89687 (2010).

Criteria	JORC Code explanation	Commentary
Criteria	JORC Code explanation	 The details of the Company's reprocessing, review and modelling of the Minyari Dome region historic Induced Polarisation survey, including IP Chargeability and resistivity anomalies, can be found in the Company's ASX report titled "Minyari Reprocessed IP Survey Results" created on 5 July 2016. Zones of mineralisation and associated waste material have not been measured for their bulk density; however, Specific Gravity ("Density") measurements continue to be taken from diamond drill core. Multi element laboratory assaying was conducted variously for a suite of potentially deleterious elements including arsenic, sulfur, lead, zinc and magnesium. Downhole "logging" of a selection of Minyari deposit RC drill holes was undertaken as part of the 2016 and 2021 drill programs using an OBI40 Optical Televiewer which generated an oriented 360 degree image of the drill hole wall via a CCD camera recorded digital image. The OBI40 system utilised also included a North Seeking Gyro-scope to measure drill hole location/deviation, and the downhole survey also measured rock density, magnetic susceptibility, natural gamma and included a borehole caliper device for measuring drill hole diameter. The combined dataset collected via the OBI40 Optical Televiewer downhole survey data has multiple geological and geotechnical uses, including but not limited to the detection and
		determination of in-situ lithological, structural and mineralisation feature orientations (i.e. dip and strike), determination and orientation of fracture frequency,
		general ground conditions/stability, oxidation conditions, ground-water table and clarity, etc.
		Information on structure type, dip, dip direction, alpha angle, beta angle, gamma angle, texture and fill material

both the Minyari and WACA gold-copper-silver-cobalt deposits, these 13 June 2017 and 27 August 2018 metallurgical reports are available to view on www.antipaminerals.com.au: (https://antipaminerals.com.au: (https://antipaminerals.com.au: (https://antipaminerals.com.au: (https://antipaminerals.com.au/upload/documents/investors/ass.announcements/2011292319.00179-611-31.ptf and https://antipaminerals.com.au/upload/documents/investors/ass.announcements/201129232007.2018-08-271.pdf) and www.ass.com.au. • This preliminary metallurgical test-work was completed at the Bureau Veritas Minerals Pty Ltd laboratories in Perth, Western Australia under the management of metallurgical consultants Strategic Metallurgy Pty Ltd in conjunction with Bureau Veritas metallurgists and Antipa's Managing Director. • The 2017 metallurgical test-work demonstrated excellent gold recoveries for both oxide and primary mineralisation from the Minyari and WACA deposits, with the 2018 metallurgical test-work confirming the potential for the Minyari and WACA deposits, with the 2018 metallurgical test-work confirming the potential for the Minyari and WACA to produce copper-gold concentrate and cobalt-gold concentrate product with extremely favourable results. Optimisation of metallurgical performance is expected via additional test-work. • In addition, the following information in relation to metallurgy was obtained from WA DMIRS WAMEX reports:	Criteria	JORC Code explanation	Commentary
			derived mainly from diamond drill core is stored in the Company's technical SQL database. No information on structure type, dip, dip direction, alpha angle, beta angle, gamma angle, texture and fill material were obtained from the WAMEX reports. Preliminary metallurgical test-work results are available for both the Minyari and WACA gold-copper-silver-cobalt deposits, these 13 June 2017 and 27 August 2018 metallurgical reports are available to view on www.antipaminerals.com.au: (https://antipaminerals.com.au/upload/documents/investors/asx-announcements/201129223150 2017-06-13-31.pdf and https://antipaminerals.com.au/upload/documents/investors/asx-announcements/2011292332007 2018-08-271.pdf) and www.asx.com.au. This preliminary metallurgical test-work was completed at the Bureau Veritas Minerals Pty Ltd laboratories in Perth, Western Australia under the management of metallurgical consultants Strategic Metallurgy Pty Ltd in conjunction with Bureau Veritas metallurgists and Antipa's Managing Director. The 2017 metallurgical test-work demonstrated excellent gold recoveries for both oxide and primary mineralisation from the Minyari and WACA deposits, with the 2018 metallurgical test-work confirming the potential for the Minyari and WACA to produce copper-gold concentrate and cobalt-gold concentrate product with extremely favourable results. Optimisation of metallurgical performance is expected via additional test-work. In addition, the following information in relation to

Criteria	JORC Code explanation	Commentary
		long costean across the Minyari deposit. The bulk samples were 8 tonnes grading 1.5 g/t gold and 8 tonnes grading 3.57 g/t gold from below shallow cover in the costean. However, it would appear the Newmont metallurgical test-work for these two bulk samples was never undertaken/competed as no results were subsequently reported to the WA DMIRS; Newmont Holdings Pty Ltd also collected drill hole metallurgical samples for Minyari deposit oxide and primary mineralisation (i.e. WAMEX 1986 report A19770); however, subsequent reporting of any results to the WA DMIRS could not be located suggesting that the metallurgical test-work was never undertaken/competed. Newcrest Mining Ltd describe the Minyari deposit gold-copper mineralisation as being typical of the Telfer gold-copper mineralisation. In 2004 and 2005 (WAMEX reports A71875 and A74417) Newcrest commenced metallurgical studies for the Telfer Mine and due to the similarities with the Minyari mineralisation a portion of this Telfer metallurgical test-work expenditure was apportioned to the then Newcrest Minyari tenements. Whilst Telfer metallurgical results are not publicly available, the Telfer Mining operation (including ore processing facility) was materially expanded in the mid-2000's and continues to operate with viable metallurgical recoveries (for both oxide and primary mineralisation).
Further work	 The nature and scale of planned further work (e.g. tests for lateral extensions or depth extensions or large-scale step-out drilling). Diagrams clearly highlighting the areas of possible extensions, including the main geological interpretations and 	Further exploration activities, including RC ± diamond core drilling, at various prospects (e.g. GEO-01) and geophysical/geochemical targets across the Minyari Dome Project during H1 FY2024.

Criteria	JORC Code explanation	Commentary
	future drilling areas, provided this information is not commercially sensitive.	 Mineral Resource Estimation (MRE) updates for Minyari and other satellite deposits may be completed in Q3 FY2024. All appropriate maps and sections (with scales) and tabulations of intercepts have been publicly or previously reported by Antipa or can sometimes be found in previous WA DMIRS WAMEX publicly available reports.