

Company Update January 2017





Nature of this document: The purpose of this presentation is to provide general information about Antipa Minerals Limited (the 'Company'). Unless otherwise stated herein, the information in this presentation is based on the Company's own information and estimates. In attending this presentation or viewing this document you agree to be bound by the following terms and conditions.

Not an offer: This presentation is for information purposes only and does not constitute or form any part of any offer or invitation to sell or issue, or any solicitation of any offer to purchase or subscribe for, any securities in the Company in any jurisdiction. This presentation and its contents must not be distributed, transmitted or viewed by any person in any jurisdiction where the distribution, transmission or viewing of this document would be unlawful under the securities or other laws of that or any other jurisdiction. This presentation is not considered a recommendation by the Company or any of its affiliates, directors or officers that any recipient invest in the Company nor does it constitute investment, accounting, financial, legal or tax advice.

Not financial product advice: This presentation does not take into account the individual investment objectives, financial situation and particular needs of each of the Company's Shareholders. You may wish to seek independent financial and taxation advice before making any decision in respect of this presentation. Neither the Company nor any of its related bodies corporate is licensed to provide financial product advice in respect of the Company's securities or any other financial products.

Forward-looking statements: This presentation may include forward-looking statements. Forward-looking statements include, but are not limited to, statements concerning the Company's planned exploration programme and other statements that are not historical facts. When used in this document, the words such as "could," "plan," "estimate," "expect," "intend," "may," "potential," "should," and similar expressions are forward-looking statements. Although the Company believes that its expectations reflected in these forward-looking statements are reasonable, such statements involve risks and uncertainties and no assurance can be given that actual results will be consistent with these forward-looking statements.

Disclaimer: No representation or warranty, express or implied, is made by the Company that the material contained in this presentation will be achieved or prove to be correct. Except for statutory liability which cannot be excluded, each of the Company, its directors, officers, employees, advisers and agents expressly disclaims any responsibility for the accuracy, fairness, sufficiency or completeness of the material contained in this presentation, or any opinions or beliefs contained in this document, and excludes all liability whatsoever (including in negligence) for any loss or damage which may be suffered by any person as a consequence of any information in this presentation or any error or omission there from. The Company is under no obligation to update or keep current the information contained in this presentation or to correct any inaccuracy or omission which may become apparent, or to furnish any person with any further information, unless required to do so by law. Any opinions expressed in the presentation are subject to change without notice. Recipients of this presentation should make their own, independent investigation and assessment of the Company its business, assets and liabilities, prospects and profits and losses, as well as the matters covered in this presentation. Independent expert advice should be sought before any decision based on an assessment of the Company is made.

Unverified information: This presentation may contain information (including information derived from publicly available sources) that has not been independently verified by the Company.

Corporate Snapshot



Capital Structure (20 January 2017)

Ordinary Shares	1,173.3 million
Unlisted Options	96.1 million
Current Share Price	A\$0.018
Market Capitalisation	A\$21.1 million
12 month Share Price Range	A\$0.012-A\$0.066
Debt	Nil
Cash (31 December 2016) Including Rio Tinto JV funds of \$656k	A\$8.15 million

Major Shareholders

Rosanne Pty Ltd	4.81%
Тор 20	39.81%

12 Month Share Price Performance

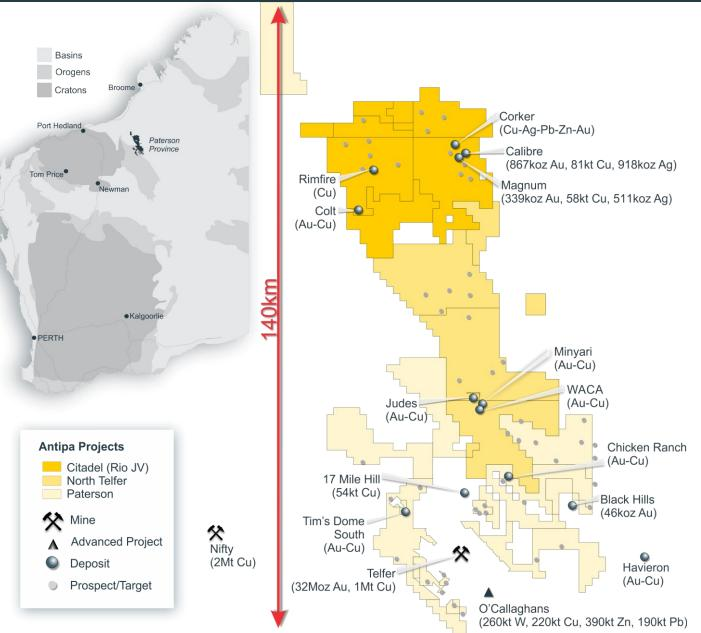


Board and Management

Stephen Power LLB Executive Chairman	Commercial lawyer with 30 years experience advising participants in the resources industry in Australia and overseas including Africa and South America. Previously a Non-Executive Director of Karoon Gas Australia Ltd. Former external legal advisor to LionOre Mining International.
Roger Mason BSc (Hons), MAusIMM Managing Director	Geologist with 29 years resources industry experience involving mining, project, exploration and business development roles covering a range of commodities. Australian and overseas experience including Africa and North America. Former General Manager Geology for LionOre Australia and Norilsk Nickel Australia.
Mark Rodda BA, LLB Non-Executive Director	Lawyer with 20 years private practice, in-house legal, corporate secretary and consultancy experience. Extensive experience in the management of acquisitions, financings and restructuring initiatives. Non-Executive Director of Platypus Minerals Ltd. Former Chairman of Coalspur Mines. Former General Counsel and Corporate Secretary for LionOre Mining International.
Peter Buck MSc, MAusIMM Non-Executive Director	Geologist with 40 years international exploration and production experience. Associated with the discovery and development of a number of mineral deposits in Australia and Brazil. Non-Executive Director of Independence Group NL. Previous board positions with PMI Gold, Gallery Gold and Breakaway Resources. Former Director - Exploration and Geology for LionOre Australia.
Gary Johnson MAusIMM, MTMS, MAICD Non-Executive Director	Metallurgist with 35 years experience as a metallurgist, manager, owner and executive. Former Director of LionOre International related company's Tati Nickel and WMT, which developed and commercialised the Activox technology. Chairman of Platypus Minerals Ltd. Principal of Strategic Metallurgy, Director of Metallurgy Pty Ltd, Lepidico Ltd and St Georges Platinum and Base Metals Ltd. Former Non-Executive Director of both Hard Creek Nickel Corporation and Potash West NL. Former Managing Director of LionOre Technology and Norilsk Nickel Australia.

An Exploration Company with a Difference





Large Scale World Class Asset

- Three Large Projects Citadel, North Telfer and Paterson
- +4,400 km² tenement holding in the underexplored but demonstrated World Class Paterson Province in Western Australia extending to within 3km of Telfer

Medium and Long Term Growth Opportunities

- Citadel Project
 - Rio Tinto/Antipa focussing on long term Tier 1 discoveries
 - Calibre and Magnum resources 1.2 Moz gold, 139kt copper and 1.4 Moz silver open in most directions

• North Telfer Project

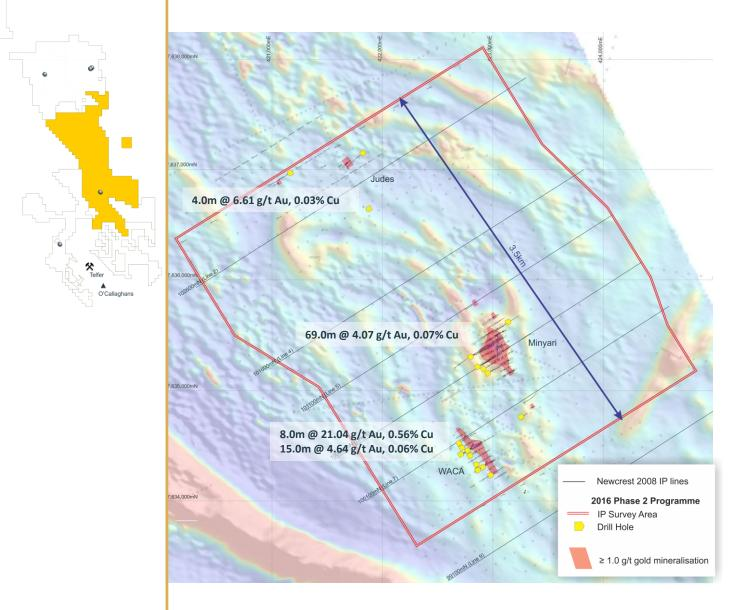
- 100% owned and includes Minyari and WACA deposits which provide immediate exploration and short term development opportunities – shallow, high-grade goldcopper with longer term upside
- Significant brown and greenfield exploration upside for high-grade mineralisation

Experienced Management

 In excess of 150 years of management experience with LionOre Mining International and WMC

North Telfer Project – Focus on Minyari Dome





North Telfer Project 100% Owned by Antipa

Development Opportunity

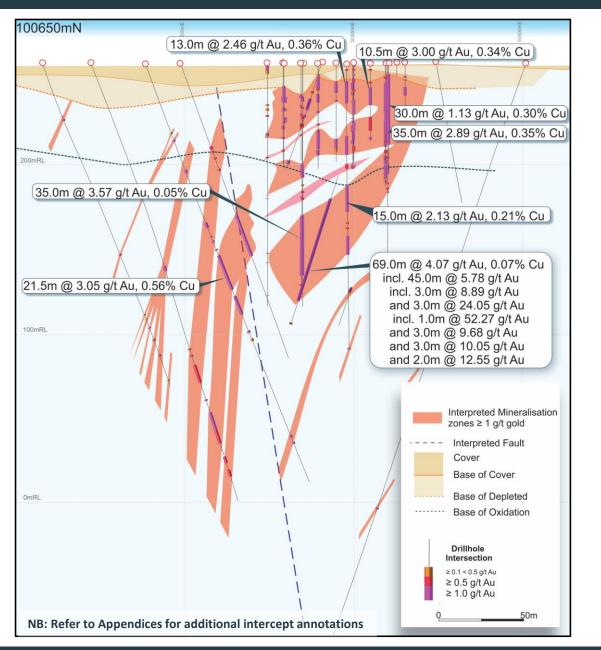
Minyari Deposit provides immediate exploration and short term development opportunities:

- Minyari and WACA deposits provide immediate exploration and short term development opportunities:
- Shallow / high-grade gold / copper with longer term upside
- Geologically similar to Telfer Dome
- Potentially open-pittable mineralisation commences between 1 and 20m below the surface (avg 10m)
- Limited effective drilling beyond the Minyari or WACA deposits, existing drilling only shallow
- Close to infrastructure Just 40km from the Telfer Mine

NB: Judes intersection 4.0m at 6.61 g/t gold and 0.03% copper from 88.0m from historic drill hole MHR69

North Telfer Project – Minyari Deposit





Minyari Deposit high-grade gold ± copper

- + 300m strike length
- Up to 160m in width
- Up to 60m in thickness
- Open down dip (from below 100 to 580 vertical metres) and potentially along strike

2016 Phase 1 RC Drilling programme Highlights

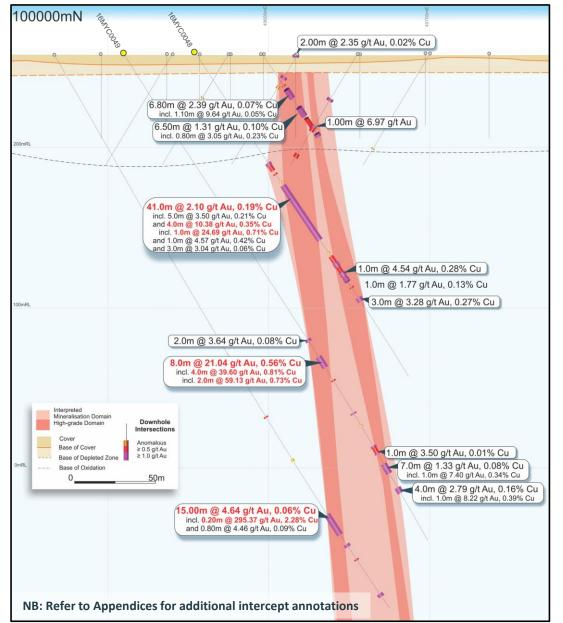
- 69.0m at 4.07 g/t gold and 0.07% copper from 92.0m (16MYC0006)
 - Incl. 3.0m at 24.05 g/t gold and 0.41% copper
 - Incl. 3.0m at 10.05 g/t gold and 0.03% copper
- 35.0m at 3.57 g/t gold and 0.05% copper from 87.0m (16MYC0006)
 - Incl. 21.0m at 4.8 g/t gold and 0.04% copper
 - Incl. 4.0m at 11.34 g/t gold and 0.03% copper
- 30.0m at 2.55 g/t gold and 0.31% copper from 14.0m (16MYC0008)
 - Incl. 9.0m at 5.52 g/t gold and 0.34% copper
 - Incl. 1.0m at 18.6 g/t gold and 0.23% copper
- 23.0m at 3.16 g/t gold and 0.32% copper from 7.0m (16MYC0015)
 - Incl. 1.0m at 7.68 g/t gold and 0.62% copper
 - And 2.0m at 6.77 g/t gold and 0.66% copper

2016 Phase 2 Drilling programme of 2 RC holes (540m) and 3 Diamond holes (1,561m) – Awaiting Results

Antipa Minerals – Company Update - January 2017

North Telfer Project – WACA Deposit





WACA Deposit high-grade gold ± copper

- 700m southwest of the Minyari deposit
- 550m strike length
- 2 main lodes within a corridor up to 50m in width
- High-grade gold zone +300m of vertical continuity
- Open down dip (from below 90 to 340 vertical metres)

Highlights of 2016 Phase 2 RC Drilling programme of 8 holes (2,265m) – Results available for first 3 holes only

- 8.0m at 21.04 g/t gold (uncut), or 8.0m at 13.75 g/t gold (using 30 g/t top-cut) and 0.56% copper from 224.0m (16MYC0049)
 - Incl. 4.0m at 39.60 g/t gold (uncut), or 4.0m at 25.03 g/t gold (using 30 g/t top-cut) and 0.81% copper
- 41.0m at 2.10 g/t gold and 0.19% copper from 98.0m (16MYC0048)
 - Incl. 5.0m at 3.50 g/t gold and 0.21% copper
 - Incl. 1.0m at 24.69 g/t gold and 0.71% copper
- Results for 5 RC drill holes to be released shortly

Highlights of Historic Drill holes

- 15.0m at 4.64 g/t gold and 0.06% copper from 333.0m (MHC20002)
 - Incl. 0.2m at 295.37 g/t gold and 0.2.28% copper
- 5.7m at 10.89 g/t gold and 0.06% copper from 48.7m (MWC998-1)
- 6.8m at 2.39 g/t gold and 0.07% copper from 28.6m (MWC1000-1)
- 5.6m at 2.23 g/t gold and 0.12% copper from 19.2m (MWC998-1)





Oxide Mineralisation

Minyari Deposit oxide gold-copper mineralisation commences from as little as 1 metre below the surface

Surface Costean sample results were:

- 8.0 tonnes at 3.57 g/t gold; and
- 8.0 tonnes at 1.50 g/t gold

Primary Mineralisation

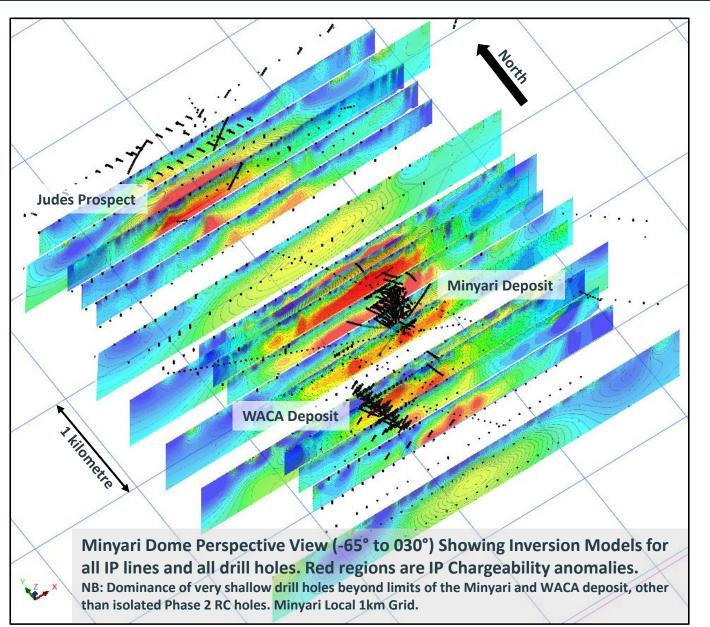
Minyari Deposit primary gold-copper-silver mineralisation open below 580 vertical metres below the surface (i.e. MHC20001 847.5m total hole depth)

MHC20001 Drill results included:

- 6.0m at 3.23 g/t gold and 0.23% copper from 540.0m;
- 16.0m at 2.50 g/t gold and 0.54% copper from 614.0m;
 - Incl. 1.55m at 15.21 g/t gold and 3.69% copper and 13.60 g/t silver from 615.5m

North Telfer Project – Minyari Dome Induced Polarisation (IP)

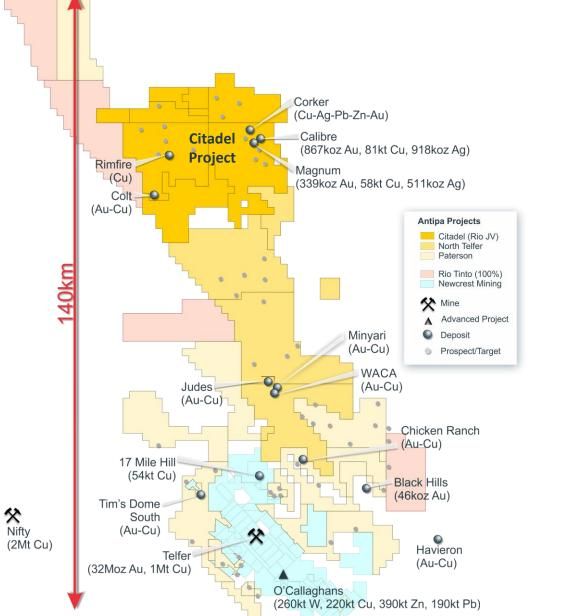




Minyari Dome IP Survey

- Extensive IP survey coverage across 3.7km generates significant number of chargeability anomalies
- Majority of IP anomalies are untested
- Drill testing of new IP mineralisation targets commenced with 5 RC holes and 2 diamond holes completed during Phase 2
- Awaiting results of Phase 2 drill holes
- Further drill testing required





Citadel Project

- 1,335km² under-explored region
- Hosts two large mineralised systems Calibre and Magnum
- Resources 1.2M oz gold, 139kt copper and 1.4Moz silver open in most directions
- Recently discovered 4.8km copper mineralisation trend at Rimfire
- Number of untested targets

Rio Tinto Farm-in 2015

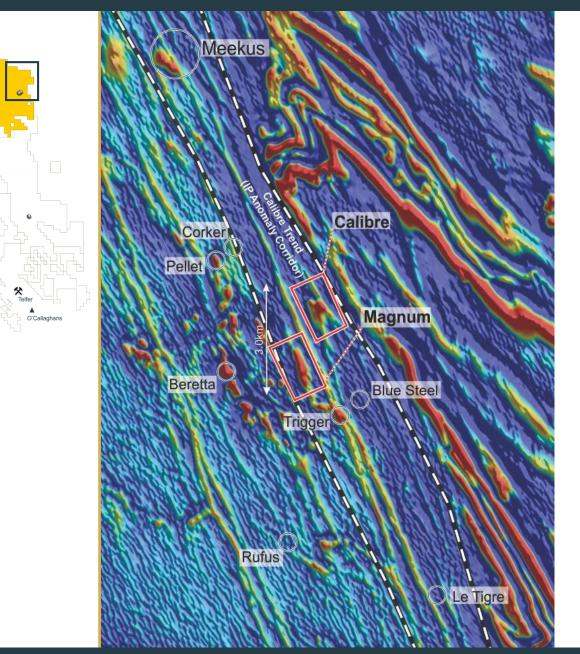
Rio may fund up to A\$60 million to earn up to a 75% interest in the Citadel Project by incurring the following exploration expenditure

- \$3 million by 10 April 2017
- \$8 million within a further 3 year period to earn a 51% Joint Venture interest
- \$14 million within a further 3 year period to earn a 65% Joint Venture interest
 - Antipa may resume contributions at this stage to retain 35%
- \$35 million within a further 3 year period to earn a 75% Joint Venture interest

Antipa remains the operator during the initial \$3 million expenditure period

Citadel Project – Rio Tinto Farm-in





Calibre Deposit

Inferred Mineral Resource 47.8Mt at 0.56 g/t Au, 0.17% Cu and 0.60 g/t Ag for 867koz Au, 81kt Cu and 918koz Ag

- Multi commodity gold, copper, silver, tungsten
- Large scale mineral system
 - > 1.3km in strike
 - Up to 480m across strike
 - > 550m below surface
 - Open in most directions
- Intersection highlights

30.0m at 2.30 g/t gold and 0.48% copper from 107.0m (15ACC0001) 81.0m at 1.83 g/t gold and 0.15% copper from 93.0m (15ACC0042) 373.3m at 0.60 g/t gold and 0.19% copper from 90.0m (13AMD0033)

Magnum Deposit

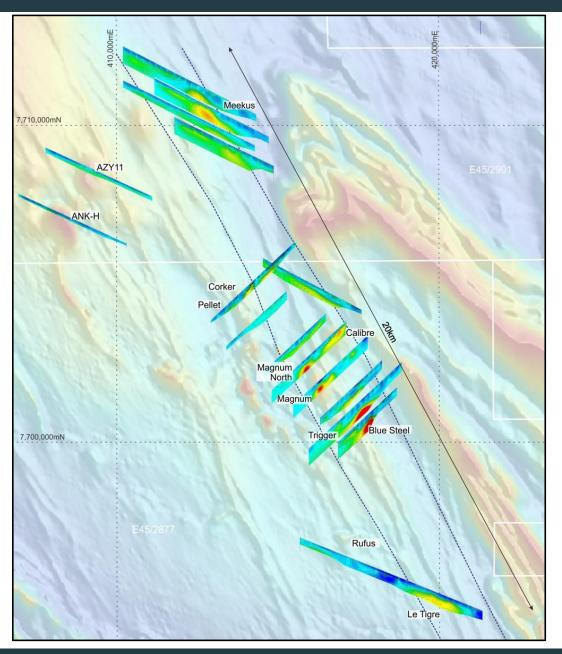
Inferred Mineral Resource 16.1Mt at 0.66 g/t Au, 0.36% Cu and 0.99 g/t Ag for 339koz Au, 58kt Cu and 511koz Ag

- Less than 2km from Calibre
- Multi commodity gold, copper, silver ± tungsten
- Large scale mineral system
 - > 2km in strike
 - Up to 600m across strike
 - > 600m below surface
 - Open in most directions
- Intersection highlights

112.0m at 1.92 g/t gold and 0.10% copper from 450.0m (AKD09) 35.0m at 2.45 g/t gold and 0.11% copper from 230.0m (AKD06) 30.0m at 1.41 g/t gold and 1.59% copper from 264.0m (AKD05)

Citadel Project – 2016 Phase 1 Exploration Programme





Citadel Induced Polarisation (IP) Survey

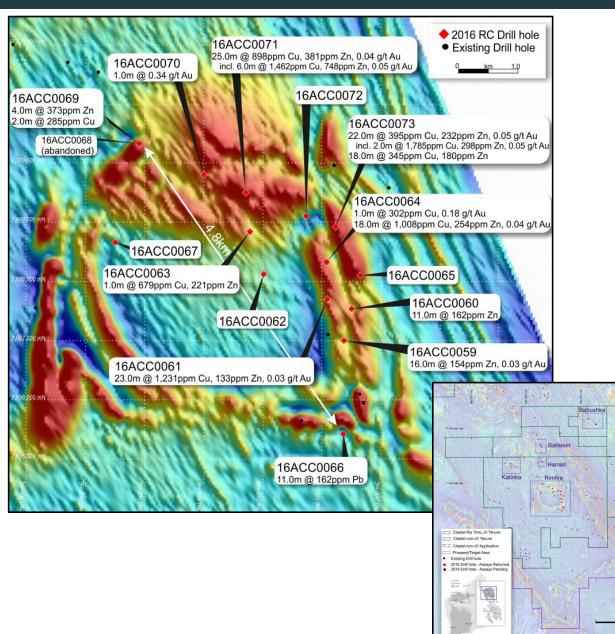
Completed May 2016

Multiple high priority IP chargeability anomalies along a 20km corridor including the Calibre and Magnum deposits

- Blue Steel = 500 to 1,000m long (and open) IP anomaly, stronger than Magnum and Calibre, approximately 3km from Calibre
- Meekus = 500 to 1,000m long (potentially open) IP anomaly, similar in intensity to Calibre, approximately 8km north of Calibre
- Magnum North = IP anomaly possible extensions to Magnum Mineral Resource 600 to 1,200m to the north
- Detection of known Calibre and Magnum mineralisation validation of IP survey method
- Additional lower priority IP anomalies across project region

Citadel Project – 2016 Phase 2 Exploration Programme





Drilling RC Programme tested various gold-copper geophysical targets

• 34 RC holes (5,215m) and 1 diamond drill hole (661m) completed late December 2016

Rimfire

4

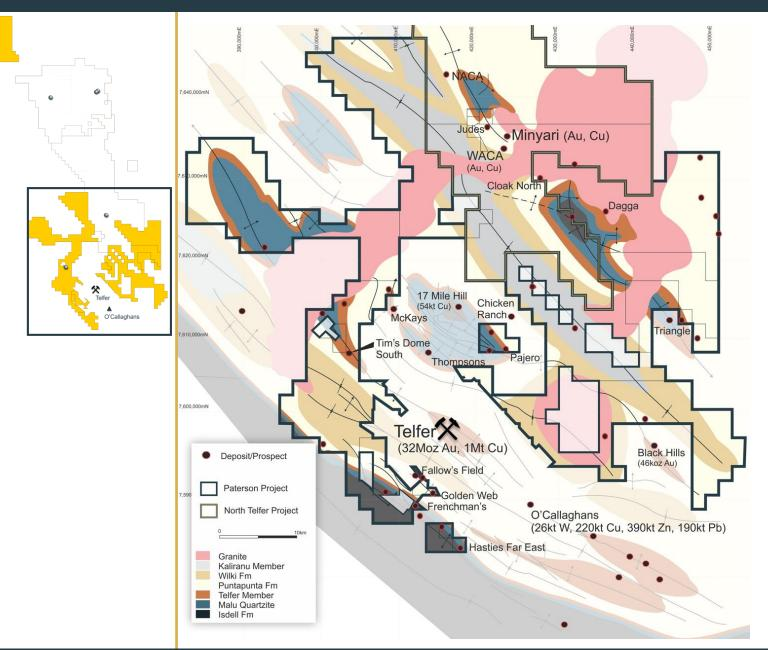
- 4.8km long copper mineralised trend identified at Rimfire including:
 - 23.0m at 0.12% copper in 16ACC0061 from 61.0m downhole
 - 25.0m at 0.09% copper in 16ACC0071 from 56.0m downhole
 - 18.0m at 0.10% copper in 16ACC0064 from 67.0m downhole
 - Additional metal associations include silver, zinc ± tungsten ± lead
- Rimfire trend considered highly significant for a reconnaissance style drilling programme Providing compelling targets for follow-up

Blue Steel and Meekus

- Initial drill testing of Blue Steel and Meekus IP targets did not appear to discover sufficient sulphide mineralisation or false positive indicators (e.g. black shale, etc) to explain IP chargeability anomalies
 - Blue Steel and Meekus IP anomalies appear to remain unexplained
 - Follow up exploration required
- Results pending for a further 10 drill holes, including the diamond drillhole at Blue Steel, across several target areas

Paterson Project – Additional Opportunities





Paterson Project

- 1,711 km² of highly prospective ground comes to within 3km of the Telfer Mine
- Shallow cover to sub cropping
- Limited to no exploration for 20 years
- Predominantly shallow drilling ± surface geochemistry
- Limited to no ground based geophysics (i.e. IP or EM)

Key elements for hosting significant gold, base metal and tungsten deposits

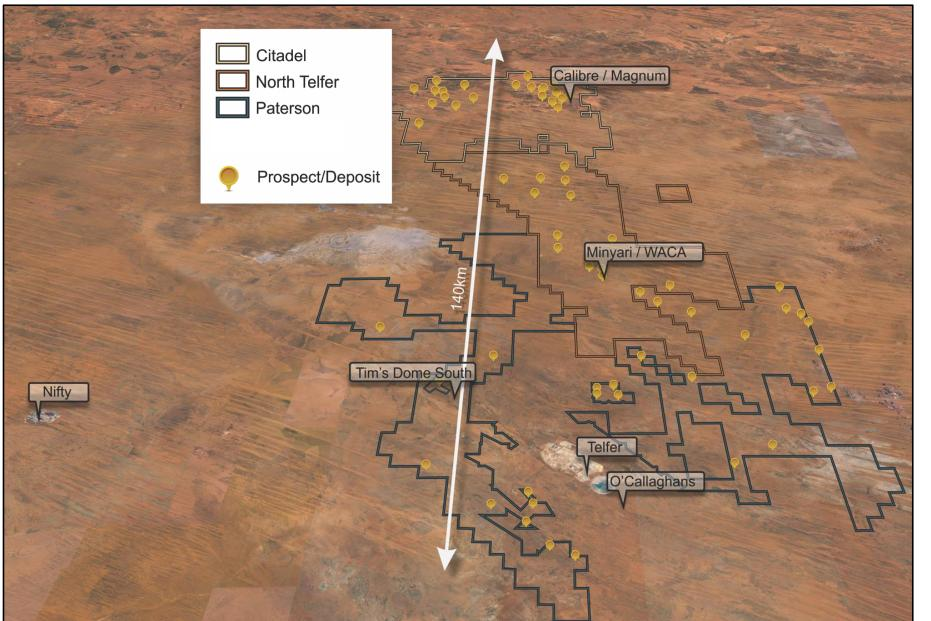
- Fertile granites (heat ± metal sources)
- Formations which host both the Telfer and O'Callaghans deposits
- Including reactive carbonate bearing rocks
- Domal features and favourable fault architecture

Antipa's combined +3,000km² North Telfer and Paterson Projects

 Provide a very substantial pipeline of exploration opportunities from Greenfield to Brownfield including advanced mineral assets

Antipa Unlocking the Paterson Province





News Flow

- Citadel and Minyari RC and Diamond drilling and IP results due by end of February 2017.
- Announcement and
 commencement of 2017 Phase 1
 Drilling programme at Minyari
 Dome March/April.
- Rio Tinto election on Citadel Farmin and announcement of Citadel Exploration Programme - April 2017.

Appendices

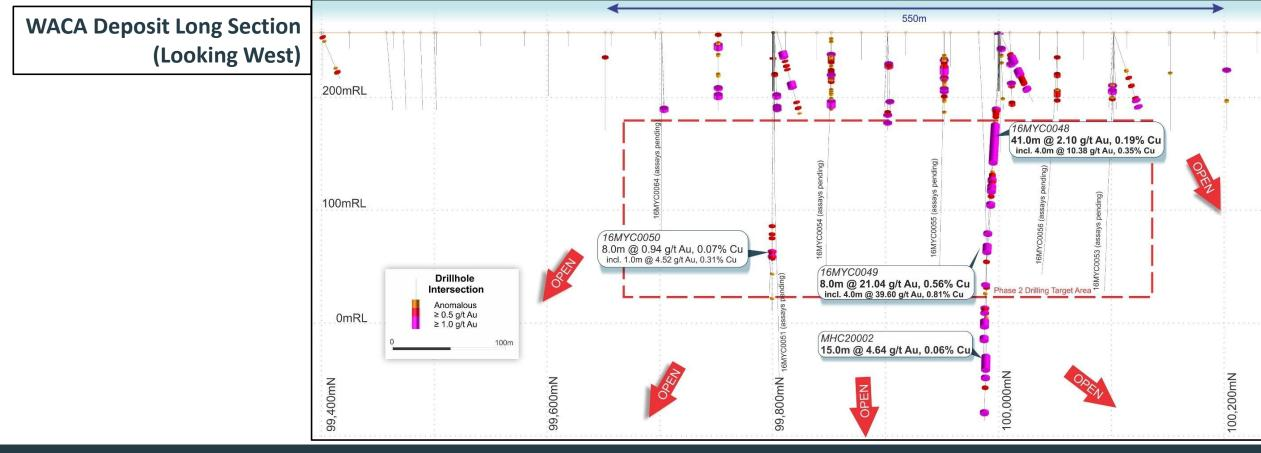






WACA Deposit high-grade gold ± copper

- 700m southwest of the Minyari deposit
- 550m strike length
- 2 main lodes within a corridor up to 50m in width
- High-grade gold zone +300m of vertical continuity
- Open down dip (from below 90 to 340 vertical metres)
- Prior to the Company's Phase 2 exploration programme only 1 hole tested the entire region deeper than 90m below the surface (i.e. MHC20002 = 15.0m at 4.64 g/t Au and 0.06% Cu 300m below surface



North Telfer Project – WACA Deposit



2.00m @ 2.35 g/t Au, 0.02% Cu

2.00m @ 1.92 g/t Au 1.00m @ 6.97 g/t Au

2.00m @ 1.40 g/t Au, 0.19% Cu

1.0m @ 1.55 g/t Au, 0.65% Cu

1.0m @ 4.54 g/t Au, 0.28% Cu 1.0m @ 1.77 g/t Au, 0.13% Cu

3.0m @ 3.28 g/t Au, 0.27% Cu

📕 1.0m @ 2.65 g/t Au, 0.06% Cu

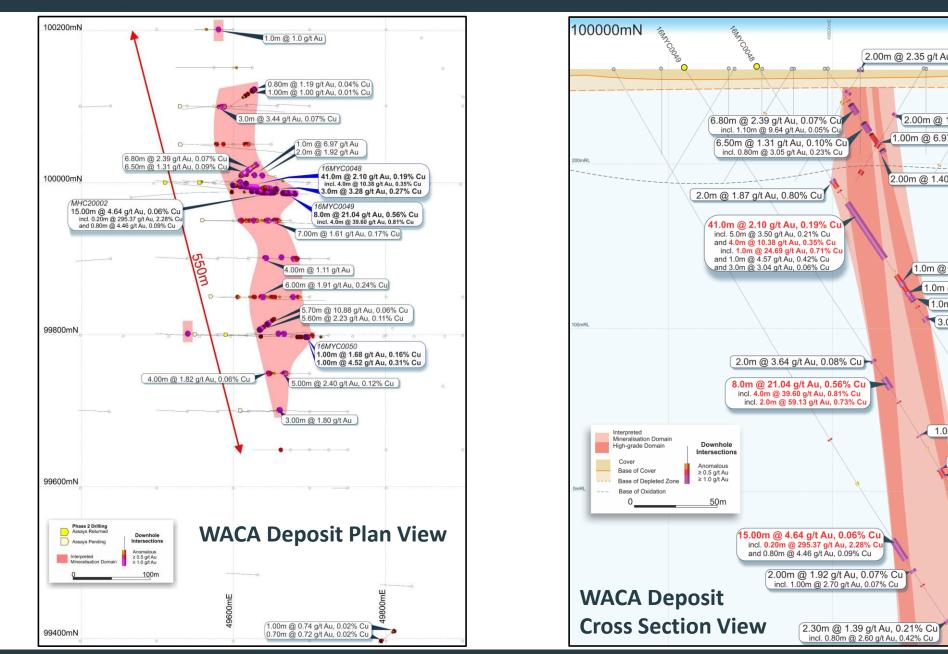
1.0m @ 1.95 g/t Au, 0.08% Cu

1.0m @ 3.50 g/t Au, 0.01% Cu

🛀 7.0m @ 1.33 g/t Au, 0.08% Cu

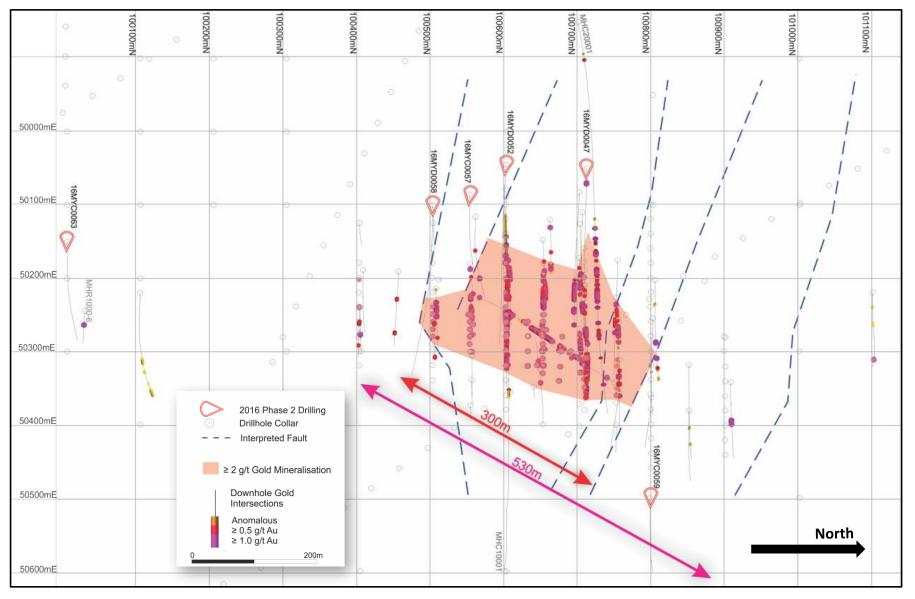
incl. 1.0m @ 7.40 g/t Au, 0.34% Cu

🛀 4.0m @ 2.79 g/t Au, 0.16% Cu incl. 1.0m @ 8.22 g/t Au, 0.39% Cu



Antipa Minerals – Company Update - January 2017





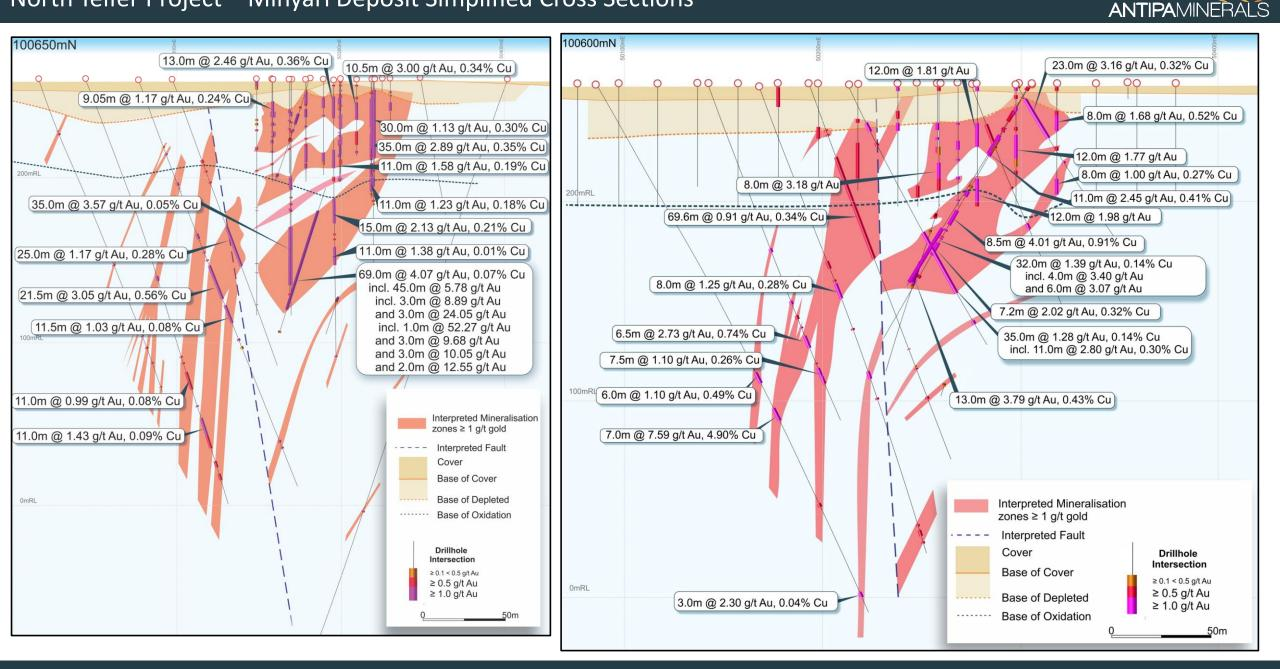
Minyari Deposit high-grade Au ± Cu:

- + 300m strike length
- Up to 160m in width
- Up to 60m in thickness
- Open down dip
- Potentially open along strike

2016 Phase 1 RC Intersection Highlights include:

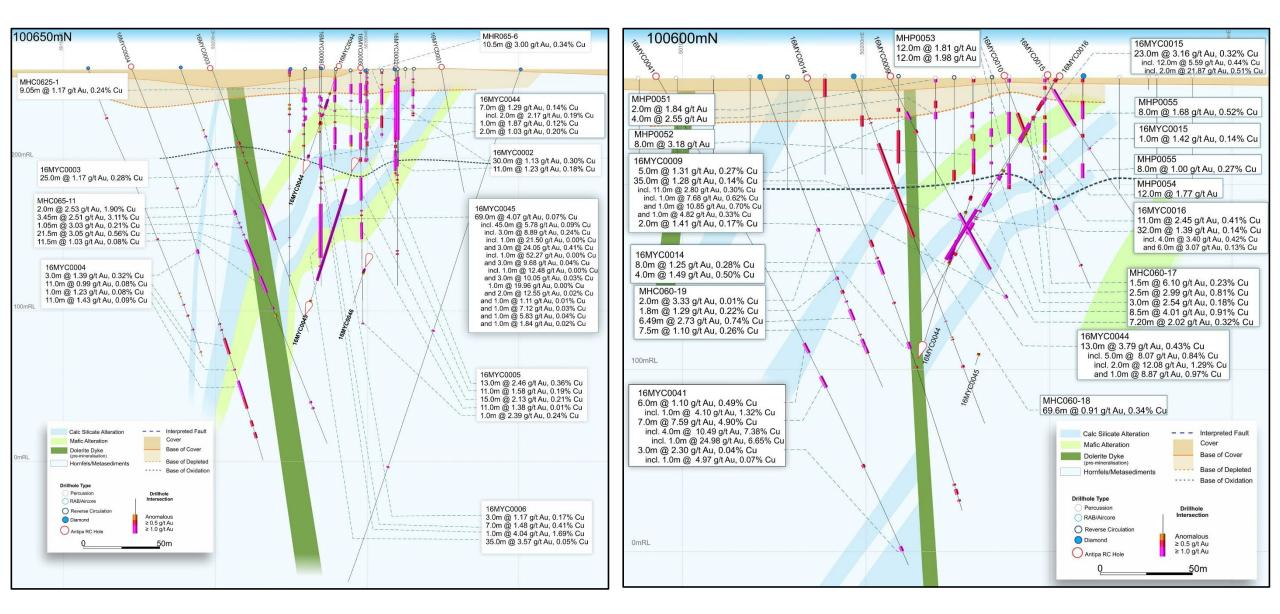
- 69.0m at 4.07 g/t gold and 0.07% copper from 92.0m (16MYC0006)
 - Incl. 3.0m at 24.05 g/t Au and 0.41% Cu
 - Incl. 3.0m at 10.05 g/t Au and 0.03% Cu
- 35.0m at 3.57 g/t gold and 0.05% copper from 87.0m (16MYC0006)
- Incl. 21.0m at 4.8 g/t Au and 0.04% Cu
 - Incl. 4.0m at 11.34 g/t Au and 0.03% Cu
- 30.0m at 2.55 g/t gold and 0.31% copper from 14.0m (16MYC0008)
 - Incl. 9.0m at 5.52 g/t Au and 0.34% Cu
 - Incl. 1.0m at 18.6 g/t Au and 0.23% Cu
- 23.0m at 3.16 g/t gold and 0.32% copper from 7.0m (16MYC0015)

North Telfer Project – Minyari Deposit Simplified Cross Sections



North Telfer Project – Minyari Deposit Detailed Cross Sections





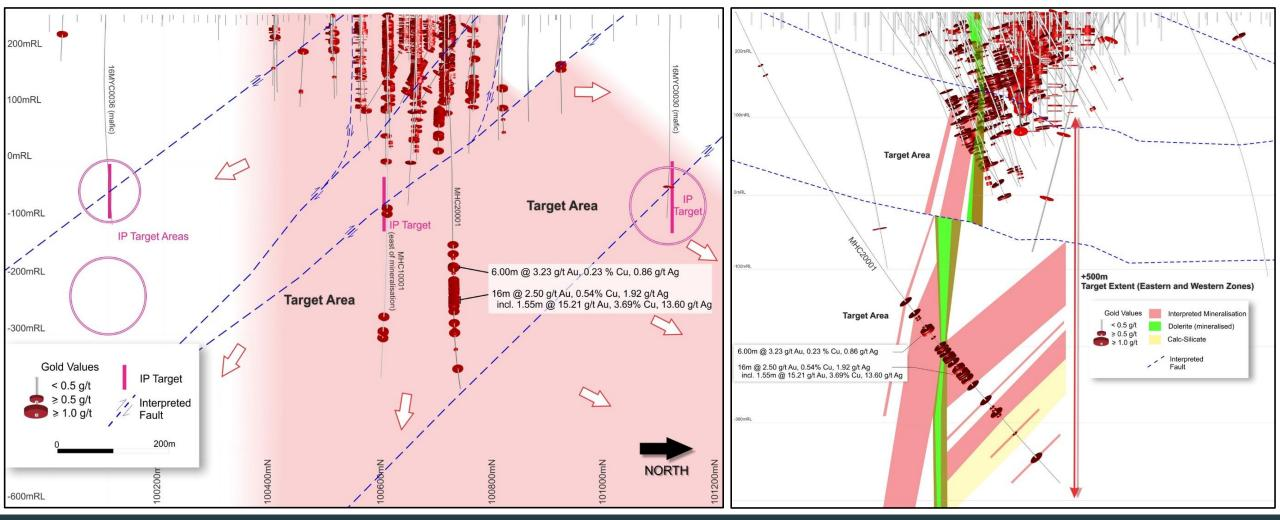


Minyari Deposit Phase 2 Drilling Targets

• Extend and evaluate the Minyari deposit high-grade gold-copper mineralisation zones remain open along strike, down dip and/or down plunge via drilling

CROSS SECTION

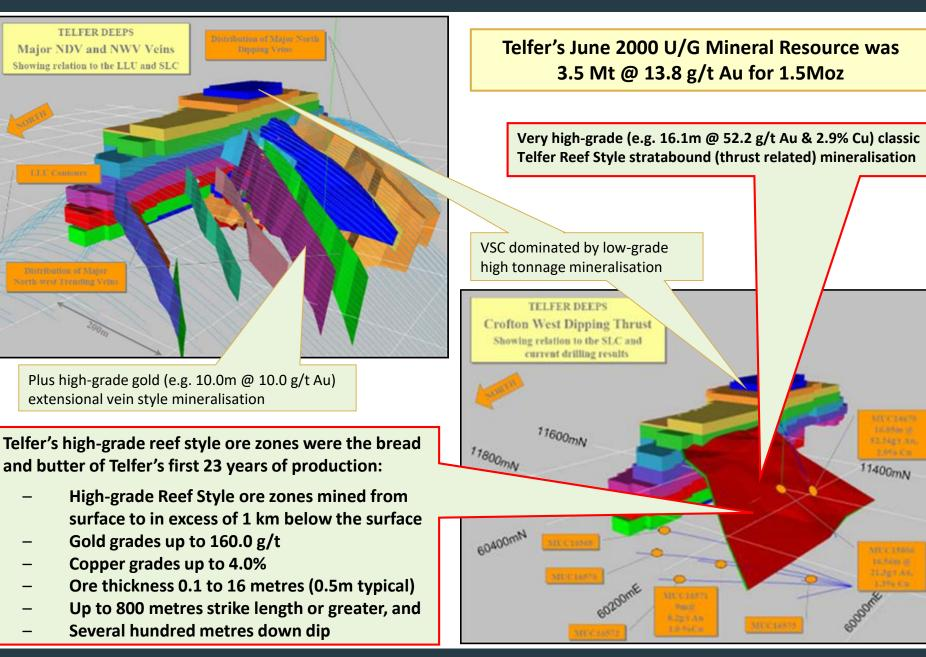
LONG SECTION



Antipa Minerals – Company Update - January 2017

Telfer Gold-Copper Deposit - High-Grade Mineralisation





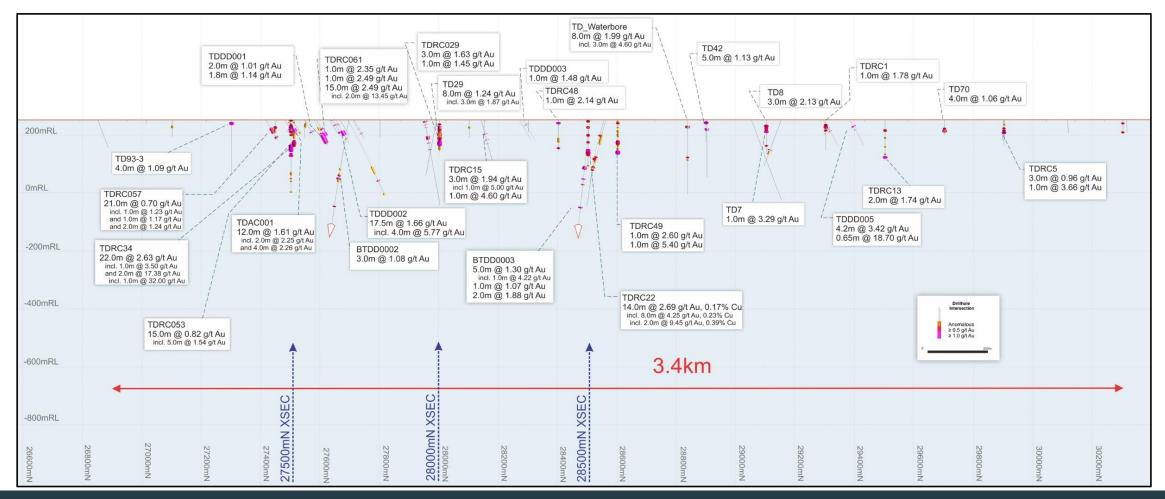
Source: Newcrest Exploration Seminar April 2003: ASX Lodged: http://www.asx.com.au/asxpdf/20030409/pdf/00355204.pdf

_



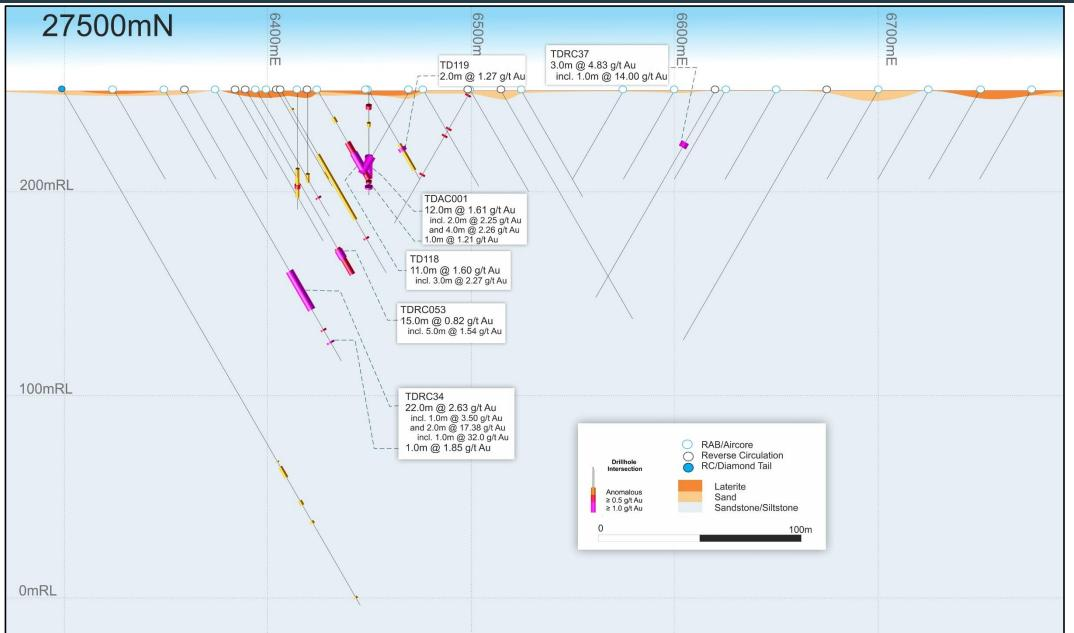
Tim's Dome South deposit - Significant gold mineralisation

- Up to 200m wide gold vein bearing corridor over 4km in strike length
- Shallow gold mineralisation commences from as shallow as 1m below the surface with variable surface outcrop
- Located just 12km northwest along strike from Newcrest's giant Telfer gold-copper-silver mine
- Interpreted to be a re-emergence of the Telfer Dome structure
- Large Exploration upside limited drill testing average hole depth just 60m and only 17 holes deeper than 140m below the surface



Paterson Project – Additional Opportunities – Tim's Dome South Deposit Cross Section

ANTIPAMINERALS





Competent Persons Statement – Exploration Results

The information in this report that relates to the Exploration Results is extracted from the following:

- Reports entitled various relating to Citadel Project and North Telfer Project created between 7 September 2011 and 20 January 2017, including:
- Report entitled "Citadel Project VTEM Electromagnetic Survey Extends Existing Magnum Target Area and Defines New Generation of High Priority Targets" created on 2 September 2011;
- Report entitled "Citadel Project Corker and Magnum Drilling Update" created on 13 June 2012;
- Report entitled "Citadel Project Corker and Magnum Second Drilling Update" created on 2 July 2012;
- Report entitled "Citadel Project Drilling Update Exploration Upside Expanded" created on 3 August 2012;
- Report entitled "Citadel Project Phase 2 Drilling Programme Twin Success" created on 13 December 2012;
- Report entitled "Calibre and Magnum Mineral Resources JORC 2012 Updates" created on 23 February 2015;
- Report entitled "Calibre Deposit Drilling Update (No 1)" created on 18 June 2015;
- Report entitled "Calibre Deposit Drilling Update (No 2)" created on 02 July 2015;
- Report entitled "Calibre Deposit Drilling Update (No 3)" created on 10 July 2015;
- Report entitled "Calibre Deposit Drilling Update (No 4)" created on 28 July 2015;
- Report entitled "Calibre 2015 Phase 2 RC Drilling Update No. 3" created on 17 November 2015;
- Report entitled "Calibre 2015 Drilling Phase 2 Results" created on 16 December 2015;
- Report entitled "Rio Tinto Antipa Citadel Project Joint Venture" created on 9 October 2015;
- Report entitled "High Grade Gold Mineralisation at Minyari Dome" created on 8 February 2016;
- Report entitled "Citadel Project Exploration Update" created on 15 March 2016;
- Report entitled "Citadel Project Commencement of IP Survey" created on 24 March 2016; and
- Report entitled "Minyari Drilling May 2016 No.1" created on 2 May 2016;
- Report entitled "Minyari Phase 2016 Phase 1 Drilling Programme Commences" created on 2 June 2016;
- Report entitled "Citadel Project IP Survey Identifies Multiple Chargeability Anomalies along 20km Calibre Trend" created on 24 June 2016;
- Report entitled "Minyari Reprocessed IP Survey Results" created on 5 July 2016;
- Report entitled "Minyari Drilling Update" created on 20 July 2016;
- Report entitled "Completion of Phase 1 Minyari Deposit RC Drilling Programme" created on 9 August 2016;
- Report entitled "Minyari Drilling Update No. 3" created on 17 August 2016;
- Report entitled "New Gold Opportunity Tim's Dome South" created on 22 September 2016;
- Report entitled "Minyari Drilling Update No. 4" created on 29 September 2016;
- Report entitled "Citadel Project Rio JV Exploration Update RC Drilling Programme" created on 10 October 2016;
- Report entitled "Citadel Project Rio JV RC Drilling Programme Commences" created on 28 October 2016;
- Report entitled "North Telfer Project Phase 2 Exploration Programme Commences" created on 31 October 2016;
- Report entitled "North Telfer Project and Citadel Project Phase 2 Exploration Programme Update" created on 16 November 2016;
- Report entitled "Antipa 100% Owned North Telfer Project Minyari Dome Drilling Update No. 1" created on 16 December 2016; and
- Report entitled "Citadel Project 2016 Phase 2 Drilling Programme Update No.2 Drilling Identifies 4.8km Copper System at Rimfire" created on 16 January 2017.

All of which are available to view on <u>www.antipaminerals.com.au</u> and <u>www.asx.com.au</u>. The Company confirms that it is not aware of any new information or data that materially affects the information included in the original market announcements.

The Company confirms that the form and context in which the Competent Person's findings are presented have not been materially modified from the original market announcements.



Competent Persons Statement - Calibre Deposit and Magnum Deposit Mineral Resources

The information in this report that relates to relates to the estimation and reporting of the Calibre deposit and Magnum deposit Mineral Resources is extracted from the report entitled "Calibre and Magnum Deposit Mineral Resource JORC 2012 Updates" created on 23 February 2015 which is available to view on <u>www.antipaminerals.com.au</u> and <u>www.asx.com.au</u>. The Company confirms that it is not aware of any new information or data that materially affects the information included in the original market announcements. The Company confirms that the form and context in which the Competent Person's findings are presented have not been materially modified from the original market announcement.